UNIVERSITY of York

This is a repository copy of Dating Kilwa Kisiwani: A thousand years of African history in an urban stratigraphy.

White Rose Research Online URL for this paper: <u>https://eprints.whiterose.ac.uk/167167/</u>

Version: Published Version

Book Section:

Wynne-Jones, Stephanie orcid.org/0000-0002-3005-8647, Horton, Mark, Fleisher, Jeffrey et al. (1 more author) (2018) Dating Kilwa Kisiwani:A thousand years of African history in an urban stratigraphy. In: Raja, Rubina and Sindbæk, Søren M., (eds.) Urban Network Evolutions: Towards and High-Definition Archaeology. Aarhus University Press, pp. 277-286.

Reuse

Items deposited in White Rose Research Online are protected by copyright, with all rights reserved unless indicated otherwise. They may be downloaded and/or printed for private study, or other acts as permitted by national copyright laws. The publisher or other rights holders may allow further reproduction and re-use of the full text version. This is indicated by the licence information on the White Rose Research Online record for the item.

Takedown

If you consider content in White Rose Research Online to be in breach of UK law, please notify us by emailing eprints@whiterose.ac.uk including the URL of the record and the reason for the withdrawal request.



Urban network evolutions

Towards a highdefinition archaeology

> Edited by Rubina Raja and Søren M. Sindbæk

Aarhus University Press | 🎲

Urban network evolutions Towards a high-definition archaeology © The authors and Aarhus University Press 2018 Cover by Louise Hilmar Illustrations: View of the Temple of Artemis in Jerash, Jordan (copyright: Rubina Raja); Comb cut from multiple pieces of deer antler and assembled with iron rivets. The word 'comb' is carved onto the surface in the Viking runic alphabet (copyright: Museum of Southwest Jutland); Segmented glass beads found in Ribe (copyright: The Museum of Southwest Jutland); Glass vessel sherds, beads and other finds from Unguja Ukuu, Zanzibar (copyright: Jason Hawkes). Back cover: Boats being loaded at Mkokotoni, Zanzibar (copyright: Søren M. Sindbæk).

The book is typeset in Adobe Garamond and printed by Narayana Press Printed in Denmark

ISBN 978 87 7184 623 2

Aarhus University Press Finlandsgade 29 DK-8200 Aarhus N www.unipress.dk





/ In accordance with requirements of the Danish Ministry of Higher Education and Science, the certification means that a PhD level peer has made a written assessment justifying this book's scientific quality.

Acknowledgements by the editors

The editors would like to thank the Danish National Research Foundation (DNRF grant 119) for giving us the opportunity to pursue research on urban societies and their network dynamics in such a grand way, which the grant makes possible. Without the generous support of the foundation, this book and many other publications, which have come out over the last few years, would not have been possible to realise. Centre for Urban Network Evolutions (UrbNet), which is based on the grant awarded by the DNRF, has grown immensely over the last years and this book showcases much of the ongoing work undertaken within the framework of the centre.

We furthermore also thank the Carlsberg Foundation for funding several projects, which have served as springboards for developing the centre idea and which have also allowed us to run large-scale fieldwork projects testing out some of the ideas developed within the framework of the centre. A number of other funders should also be thanked and they have been mentioned in all the relevant contributions.

We are grateful to all funders, who have contributed in a variety of ways to make UrbNet a reality and let us undertake research, despite the costs, which this involves.

We would also like to thank Mie Egelund Lind and Eva Mortensen warmly for the minutious copy-editing of the book and for keeping everything together during the process. Without them the book would not have come together this speedily. Thanks go to Aarhus University Press for turning around the peer-review process quickly as well as the lay-out of the book and the printing of it. Finally, the biggest thanks goes to our wonderful colleagues and staff at UrbNet and in its many projects, who have contributed their energy and acumen to this great research venture in general and to the making of this volume in particular.

Rubina Raja and Søren M. Sindbæk, UrbNet, Aarhus June 2018

Contents

Acknowledgements by the editors 5

INTRODUCTION 11

Urban network evolutions: Exploring dynamics and flows through evidence from urban contexts 13

Rubina Raja & Søren M. Sindbæk

ROME AND ITS CITIES 19

A high-definition approach to the Forum of Caesar in Rome: Urban archaeology in a living city 21 Jan Kindberg Jacobsen & Rubina Raja

Burial and birds in pre-urban Rome 27 Nora M. Petersen

Caesar's Forum: Excavating Italian Iron Age 35 Sine Grove Saxkjær & Gloria Paola Mittica

The Archaic period on the Forum of Caesar: The urbanisation of early Rome 39 *Nikoline Sauer Petersen*

A space for Caesar: The heart of Rome and urban development 45 *Line Egelund*

Caesars, shepherds and cities 51 Trine Arlund Hass

Doliche and the exploration of Graeco-Roman urbanism in ancient Greater Syria 57 Michael Blömer

Public spaces and urban networks in the Roman Empire: Messene in the Peloponnese as an example of an approach 65 *Christopher Dickenson*

PALMYRA: THE URBAN DESERT 73

Urbanizing the desert: Investigating the diversity of urban networks through the images of deceased Palmyrenes 75 *Rubina Raja*

Behind the scenes: Cataloguing as a tool for exploring urban networks 81 Olympia Bobou & Rikke Randeris Thomsen

Producing funerary portraits: An urban tradition in the Syrian Desert 87 Julia Steding

The urbanization of Palmyra: The dynamics of the family cemeteries 93 Signe Krag

JERASH: FROM ROMAN TO ISLAMIC CITY 99

Urban networks and dynamics seen through urban peripheries: The case of Gerasa on the golden river 101 Achim Lichtenberger & Rubina Raja

Mortar and plaster production in Jerash: Changing perspective from macro to micro 109 *Kristine Damgaard Thomsen*

Small change in big cities: Characterising the development of everyday coinage in Jerash 117 *Thomas Birch & Vana Orfanou*

River archaeology and urban resilience in Jerash 125 Achim Lichtenberger & Rubina Raja

Urban networks seen through ceramics: Formal modelling approaches to pottery distribution in Jerash 131 Iza Romanowska, Tom Brughmans, Achim Lichtenberger & Rubina Raja

Medieval Jerash: Investigating the pottery of a Middle Islamic hamlet in the Northwest Quarter 139 Alex Peterson

Travellers and early urban archaeology in the Levant: The case of Jerash 147 *Eva Mortensen* Archaeoseismology in Jerash: Understanding urban dynamics through catastrophic events 153

Christian Svejgård Lunde Jørgensen

RIBE: GATEWAY TO THE VIKING AGE 159

Northern Emporium: The archaeology of urban networks in Viking-Age Ribe 161 Søren M. Sindbæk

3D scanning as documentation and analytical tool: First field experiences at the Northern Emporium excavation project, Ribe 167 Sarah Croix

Geoarchaeology and micromorphology at Ribe: A Northern Emporium in high definition 175

Barbora Wouters

Geoarchaeology of the early northern cities: Microscopic and geochemical investigations of urban spaces in Denmark 183 Pernille Lærke Krantz Trant

Viking-Age metals and urbanisation: The case of Ribe in Denmark 189 Vana Orfanou & Thomas Birch

A new calibration curve for improved radiocarbon dating of urban contexts 197 Bente Philippsen & Mikkel Fristrup Schou

Missing links: Viking-Age silver rings and urban networks 203 Mahir Hrnjic

THE MAKING OF MEDIEVAL URBANITY 209

An urban way of life: How to approach the study of networks and practices in medieval Odense, Denmark 211 *Kirstine Haase*

Towards the making of a town: Urbanity as practice and way of life in medieval Copenhagen 217 Hanna Dahlström

The chronology of two medieval cemeteries in central Copenhagen: Bayesian modelling and archaeological relative age information 223 Jesper Olsen, Bjørn Poulsen & Hanna Dahlström Trade, import and urban development: An archaeobotanical approach to economic change in medieval Denmark 229 Neeke M. Hammers

Urbanisation and commercialisation on the periphery of medieval Europe 235 *Olav Elias Gundersen*

High-definition urban fashion: Proteins reveal preferred resources for medieval leather shoes 241 *Luise Ørsted Brandt*

Interdisciplinary methods in town archaeology 249 Johan Sandvang Larsen

Gardening and food security in early southern-Scandinavian urbanism: Existing evidence and the need for a high-definition approach 255 Søren M. Kristiansen

SWAHILI EMPORIA: AFRICAN NETWORK CITIES 261

Defining space in house contexts: Chemical mapping at Unguja Ukuu, Zanzibar 263 Federica Sulas & Stephanie Wynne-Jones

Iron production technologies and trade networks in Swahili East Africa 271 *Ema Baužytė*

Dating Kilwa Kisiwani: A thousand years of East African history in an urban stratigraphy 277 Stephanie Wynne-Jones, Mark Horton, Jeffrey Fleisher & Jesper Olsen

BETWEEN URBAN WORLDS 287

Through the looking glass: Glass, high-definition archaeology and urban networks in the 8th century CE from North to South 289 *Rubina Raja & Søren M. Sindbæk*

About the authors 297

Dating Kilwa Kisiwani: A thousand years of East African history in an urban stratigraphy

1. Introduction

This chapter discusses excavations and sampling for a high-definition dating campaign at Kilwa Kisiwani, on the southern coast of Tanzania. Kilwa Kisiwani occupies an island in a drowned estuary, part of a small archipelago that includes the islands of Sanje ya Kati and Songo Mnara (Fig. 1). From around the 9th century onwards, these islands hosted a remarkable urban configuration made up of a series of stonetowns across the archipelago, now listed as a UNESCO World Heritage site. Of these, Kilwa Kisiwani is the largest and the longest-lived, having had a fluctuating urban occupation over a millennium from around 800 CE until the late 18th century. The town was extensively excavated in the 1960s (Chittick 1974) with smaller campaigns since then (Chami 2006), but only three radiocarbon dates were attempted, two of which were dismissed as stratigraphically impossible (Chittick 1974: 48-49). As one of the most enduring Swahili stonetowns, the Kilwa sequence provides a framework around which the archaeology of the coast has been shaped, and a detailed sequence of absolute dates is long overdue.

The research reported here comprised a single large exposure (4 m x 4 m) in an area of known potential immediately south of the Great Mosque. Excavations were designed explicitly to gather information for radiocarbon analyses and the quantification of artefacts: the first detailed radiocarbon chronology for any urban stratigraphy on the eastern African coast.

Excavation was undertaken as a fully stratigraphic project using the single context system, with total sieving of all the deposits together with extensive flotation to recover carbonised seeds and organic materials. The radiocarbon dating is currently underway at the Centre for Urban Network Evolutions.

2. Kilwa in global history

Kilwa is first mentioned on a Fatimid-period map of the East African coast, probably dating to the 1060s (Rapoport & Savage-Smith 2014). It rose to prominence during the peak in international maritime trade between the 13th and 15th centuries CE. This was

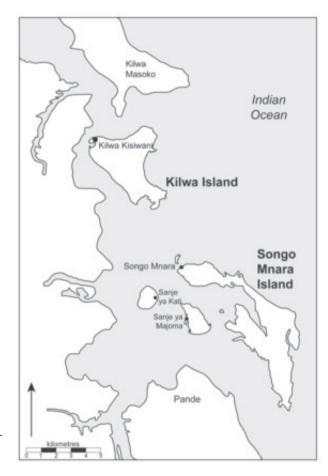


Fig. 1. Kilwa archipelago, showing islands of Sanje ya Kati and Songo Mnara (figure: S. Wynne-Jones).

the period when the 'Islamic world system' in the Indian Ocean was well established and as yet untroubled by direct incursion from European naval powers. It is widely believed that the town's prosperity derived largely from its control of the gold trade with southern Africa, and specifically, with the African state centred on Great Zimbabwe. The Moroccan traveller Ibn Battuta visited the Swahili coast in 1331 and reported on a select few of the major towns of that time: Mogadishu, Mombasa, and Kilwa. At Kilwa, he was impressed by the beauty of the architecture, the wealth and the Islamic piety of the people, and by the strength and generosity of Kilwa's sultan, al-Hasan bin Sulaiman (Freeman-Grenville 1962: 40). When the Portuguese arrived on the coast, having rounded the Cape in 1498, they gave similarly glowing impressions of the town of Kilwa, even as they set about subduing it with the construction of a fort and the redirection of much of the southern African gold trade by which the town had grown rich.

Portuguese travellers were also the first to transcribe the *Kilwa Chronicle*, a local history relating the dynastic succession of the town and giving an account of its chronology through the lens of its rulers (Freeman-Grenville 1962: 27-32). This is the earliest written version of an indigenous history for the coast, although it is complemented by



The audience court of the palace of Husuni Kubwa, one of Kilwa's unique architectural gems (photo: S. Wynne-Jones).

Fig. 2.

two further versions transcribed in later centuries from an oral tradition that clearly remained in circulation. These traditions relate the founding of seven towns along the eastern African coast by settlers from Shiraz (now in modern Iran). The story of the foundation of Kilwa refers to an Ali, who bought the island with cloth from a local chief and converted the population to Islam.

Although the so-called 'Shirazi myths' are common along the coast, retold in multiple locations as part of the origin stories for Swahili towns, they are now recognised as figurative rather than literal and do not imply the actual settlement of Persians (Pouwels 1984). Eastern African coastal towns have long been Islamic, through the conversion of their inhabitants, and the connections with the Gulf for trade are as old as the settlement of the littoral.

The *Kilwa Chronicle* does more than document the Shirazi dynasty that 'founded' Kilwa; it goes on to report on a line of rulers, and a dynastic shift to a Mahdali clan in later centuries. These histories gave the framework for the investment of significant archaeological effort into excavations at Kilwa during the 1960s, sponsored by the British Academy and what was to become the British Institute in Eastern Africa (Chittick 1974). These were seen at the time as providing confirming detail for the historical framework and for the idea that Swahili/coastal settlement was descended from Arab/Persian settler communities on the coast. Excavations focused on the largest stone monuments, which at Kilwa are extraordinary: the Great Mosque, the 14th-century palace of Husuni Kubwa (Fig. 2), and some of the larger houses and community mosques. Here, amongst

the grandeur of Kilwa's architectural legacy, the excavators found imported goods that testified to trade with the wider Islamic world, as well as a local production of silver and copper coinage that repeated some of the names in the *Kilwa Chronicle*.

3. Dates and implications

The original excavations at Kilwa were thus complicated by a flawed starting hypothesis, which looked to external sources for the origins and culture of the town. This has chronological implications as Chittick dated the archaeological phases by crossreferencing between the histories and the record of imported goods. Using a combination of imported sherds, archaeological indicators (like coins with named sultans), and architectural shifts thought to relate to new arrivals from the Islamic world, Chittick (1974: 18-19) ascribed the archaeology of Kilwa to seven phases (Table 1). The earliest levels were always poorly resolved in this scheme, with the first occupation of the site thought to relate to the 9th century CE but with a lack of direct dating evidence. Three charcoal samples submitted for radiocarbon dating seem not to have offered much assistance, dating a burnt layer at the start of the sequence to the 2nd (1825± 110 years BP) and the 7th (1370 ± 110 years BP) centuries respectively.

Since the 1960s, the idea that Swahili towns were founded by immigrants, or that they might have made up the majority of the population, has been widely demonstrated as false through a series of studies that have focused on urban origins and evolution elsewhere on the coast (Horton 1996). These studies have also challenged some of the dates assigned on the basis of imported ceramics and coins from the Kilwa mint (Horton, Oddy, & Brown 1986), and have consistently pushed back the chronology of the East African coast to encompass an earlier occupation from the 7th century CE at some coastal locations. Although the effects on Kilwa's chronology might be inferred (Chami 2006), the sequence devised by Chittick has never been directly tested.

4. The 2016 excavations

Fieldwork in 2016 set out to do just that. Under the aegis of the Songo Mnara Urban Landscape Project, which is exploring urban life in the Kilwa archipelago, we excavated a 4 m x 4 m trench to the south of Kilwa's Great Mosque. The trench was located directly next to Chittick's Trench ZLL, which was never backfilled and was visible as a massive slumped hole. This trench contained a more than 3 metre stratigraphy with features such as a lime kiln and other pits, with a full range of stratigraphic levels. The 2016 trench, KK001, was adjacent to ZLL, immediately to the south. The aim was to relocate the stratigraphy described by Chittick; this was one of the few places that he encountered levels dating to the earliest periods of the site.

We conducted a single context, stratigraphic excavation. All sediments were both dry sieved (2 mm mesh) and wet sieved (0.5 mm mesh) to recover all artefacts and faunal material. Samples from all contexts were floated for carbonised plant remains.

The excavations revealed a sequence of structures apparently covering the entire pre-

Chittick's Periods	Archaeological indicators	Histories	Trench ZLL	Tro	ench KKoo1	Possible revised dates
1a c. 800–1000	Early Gulf ceramics (white glazed wares, Turquoise Glazed Wares) Timber buildings		Strat 8/9: white sand, scatter of human bone, water hole, overlying grey midden. Above, born soils, ashy levels, pits and slots. Early Tana Tradition pottery, Plain ware.	1	73-77, 80: grey brown sandy layers 30 cm, fish bones, ash spreads, small pits, Early Tana Tradition, 1 x white glaze import	800-850
				2	60–72: multiple floor ash spreads, daub walls and post holes, at least 6 buildings, 85 cm. Plain wares, white glaze, SI, Siraf jars	850–1000
1b 1000- 1150/1200	Sgraffiato pottery, timber and daub architecture	Earliest reference to Kilwa c. 1060. Kilwa letters – Ibadhi presence c. 1115?	Strat 5/6/7: multiple red earth and ash spreads, post holes and slots suggesting 2 x rectangular buildings. Pottery mostly Plain wares	3	52, 54, 56–9: construction of tower, associated daub spread 20 cm. Hatched sgraffiato. Single silver coin.	1000–1050
2 1200–290	Later sgraffiato pottery. Earliest coins and stone buildings	Shirazi dynasty The Matam- andalin interregnum	Strat 2/3/4: construction of 4 phases of super- imposed lime kilns, 1022– 1329 cal AD. Miniature coins of Ali in flue. Green sgraffiato, Qingbai and white wares	5	36-42: infill of space around kiln/tower with rubbish, ash and daub spreads, lots of fish bones. Later sgraff pottery, Qingbai, early celadon.	1150–1200
3a c. 1290–1400	Later sgraffiato/ BY pottery Mahdali coins, Husunis and Gt Mosque extension. Husuni modelled wares, celadons	Madhali dynasty, visit of Ibn Battuta in 1331	Strat 1: upper layer of midden. Husuni modelled wares, celadon. Plaster floor of c. 1300, cut by pits and coins of Sulaiman al-Hasan and al-Hasan b. Sulaiman. Construction of Gt House	6	17–38: construction of enclosure wall, using porites blocks, early levels late scraff/ Qingbai. Use of area includes dumps and spreads with pits, with BY / celadon (post 1250) against wall.	1200–1350
3b c. 1400–1500	Monochrome pottery, wheeled wares, Blue on white. Large scale coral houses	The 'New Rain' period of Amirs and disputed sultans	Deposits removed or never present.	7	6-16: plaster floor level with mofa oven ash spreads, large pits. Associated with Gt House. Green and Blue Monochromes, celadons etc.	1350–1500
4 1500–1700	General period of decline, although little changes in material culture	Portuguese occupation 1498/ 1505–1513				
5 1700–1800	Generally late 18th century, rebuilding associated with the revival of the slave trade	Omani occupation, c. 1700; French treaty 1776				

Chittick's chronology, with finds from KK001 cross-referenced.

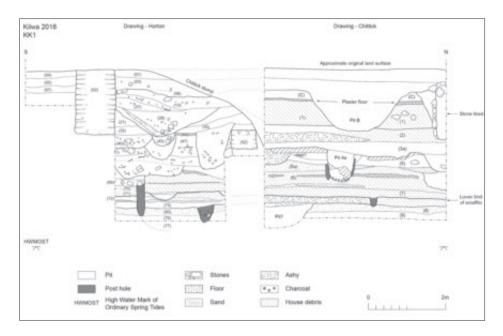
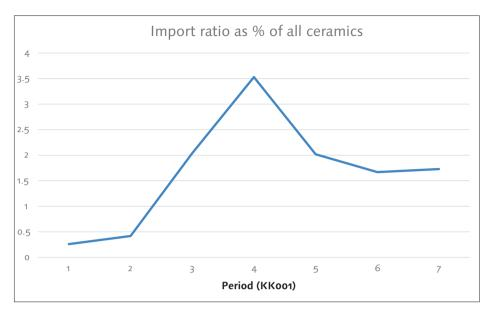


Fig. 3. Section drawing of KK001, showing multiple phases (figure: M. Horton).

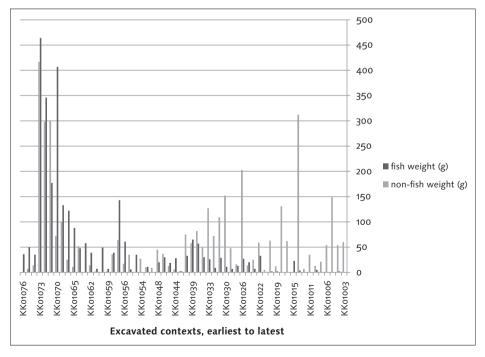
colonial chronology of the site (Table 1 & Fig. 3). The upper layers relate to coral-built structures of the 14th to 15th centuries. These were built above the foundations of an enigmatic circular structure in porites, coral blocks that had been reduced down to the foundations. A preliminary interpretation of this foundation might be that it represents an earlier minaret, destroyed during a change of sectarian allegiance. The 14th-century mosques of Kilwa do not possess minarets. Beneath this configuration of stones lay a sequence of packed-earth floors relating to wattle and daub structures.

In general, the artefact record confirms some patterns known from elsewhere, yet Kilwa has some unique aspects. As in Chittick's excavations, the imported pottery recovered provides a general chronological estimate: The post-1100 CE period is indicated by Persian late sgraffiato and blue/green monochrome pottery, and Chinese Qingbai and celadon pottery; the pre-1100 CE period is indicated by Persian pottery types: hatched sgraffiato, white glaze, and Sasanian Islamic pottery. At Kilwa, only low levels of imported ceramics are found before the 11th century. Chittick noted this and linked it to the arrival of the Shirazi at that time. Although we might now disagree with this line of argument, it is notable that Kilwa was not part of the early flourishing of trade seen at sites elsewhere from the 7th century. Instead, it had only few imported ceramics until the second millennium. The exact moment at which Kilwa was incorporated into significant trading relationships will be calibrated by dating this sequence; there is a marked upswing in import ratio (Fig. 4) in what we take to be the late 12th century CE. This will need explanation. Otherwise, we can see a more familiar pattern of shifting subsistence priorities from a diet rich in fish to one rich in non-fish protein sources



Imported sherd ratios (as % of ceramic assemblage) over time at Kilwa (figure: M. Horton).

Fig. 4.



Ratios of fish to non-fish bones in contexts recovered from KK001 (figure: M. Horton).

Fig. 5.

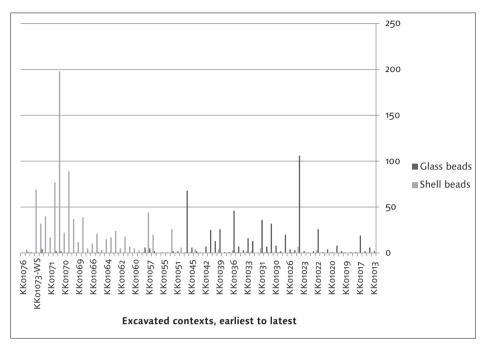


Fig. 6. Quantities of shell and glass beads in contexts recovered from KK001 (figure: M. Horton).

as the town grew in size and wealth (Fig. 5). A clear transition from the abundance of shell beads to a similar abundance of (imported) glass beads can be seen through the sequence (Fig. 6). These are trends that can be seen at a coastal scale; here we can for the first time assign them a precise chronology.

5. High-definition dating at Kilwa

Samples have been chosen from across the range of contexts excavated in KK001. These are all tightly controlled archaeological strata, representing sealed deposits such as pit fills, foundation and destruction levels. We have targeted key moments in the sequence that we see, such as the strata where we see the first instances of particular import types, the silver coin, as well as several samples from the earliest layers. We will begin with a series of ten dates from the unit, with the possibility of as many as forty radiocarbon determinations if the results justify it. This will be not only the best-dated urban sequence in Africa, but also a unique experiment in exploring possibilities for a high-definition urban chronology.

All contexts were also chosen such that they offered paired samples of marine and terrestrial carbon sources, such as fish vs. animal bone. This will also allow us to calibrate the marine reservoir effect for this region, where there is almost no information on this crucial factor affecting carbon dating in coastal contexts.

The questions that can be approached through this dating programme are of both regional and global importance. At an eastern African scale, this will offer answers to key questions about the origins and timing of coastal urban development; in combination with the data from Unguja Ukuu it will allow insights into regional variation as well. At an Indian Ocean scale, the chronological resolution will enable us to explore object flows, comparing eastern African coastal trajectories to those of the trading societies with which they were in contact. More generally, this will be the first experiment in high-resolution radiocarbon dating in a tropical, sub-Saharan African context, and will provide an important methodological case study for global archaeologies. The ability to add precision to calibration of the marine reservoir effect for the western Indian Ocean will also ensure that the work has a broad application. Kilwa's urban story thus has the opportunity once more to act on a global stage.

6. Acknowledgements

Fieldwork at Kilwa Kisiwani was funded as part of the Songo Mnara Urban Landscape Project, supported by the National Science Foundation (USA) under BCS 1123091; the Arts and Humanities Research Council (UK) under AH/J502716/1. The Songo Mnara Urban Landscape Project is carried out in collaboration with the Antiquities Division, Ministry of Natural Resources and Tourism, Tanzania, under excavation permit 14/2015/2016; ERV No. 757058.

7. Bibliography

- Chami, F. (2006). The Archaeology of Pre-Islamic Kilwa Kisiwani (Island). In: Kinahan, J. and Kinahan, J. (eds). *The African Archaeology Network: Research in Progress.* Dar es Salaam: Dar es Salaam University Press, pp. 119-150.
- Chittick, H.N. (1974). *Kilwa: an Islamic trading city on the East African coast*. Nairobi and London: British Institute in Eastern Africa.
- Freeman-Grenville, G.S.P. (1962). The East African Coast. Select Documents from the First to the Earlier Nineteenth Centuries. London: Clarendon Press.
- Horton, M.C. (1996). Shanga: The archaeology of a Muslim trading community on the coast of East Africa. Nairobi: British Institute in Eastern Africa.
- Horton, M.C., Oddy, W.A. & Brown, H. (1986). The Mtambwe Hoard. Azania XXI, 115-123.
- Pouwels, R. (1984). Oral Historiography and the Shirazi of the East African Coast. *History in Africa*, 11, 237-267. Rapoport, Y. & Savage-Smith, E. (eds.). (2014). *Kitāb Gharā`ib al-funūn wa-mulah al-'uyūn*.