

This is a repository copy of *Tourism*, transport, and land use: a dynamic impact assessment for Kaohsiung's Asia New Bay Area.

White Rose Research Online URL for this paper: https://eprints.whiterose.ac.uk/165233/

Version: Supplemental Material

Article:

Man, C-Y, Shyr, OF, Hsu, Y-Y et al. (3 more authors) (2020) Tourism, transport, and land use: a dynamic impact assessment for Kaohsiung's Asia New Bay Area. Journal of Simulation, 14 (4). pp. 304-315. ISSN 1747-7778

https://doi.org/10.1080/17477778.2020.1806748

© Operational Research Society 2020. This is an author produced version of an article published in Journal of Simulation. Uploaded in accordance with the publisher's self-archiving policy.

Reuse

Items deposited in White Rose Research Online are protected by copyright, with all rights reserved unless indicated otherwise. They may be downloaded and/or printed for private study, or other acts as permitted by national copyright laws. The publisher or other rights holders may allow further reproduction and re-use of the full text version. This is indicated by the licence information on the White Rose Research Online record for the item.

Takedown

If you consider content in White Rose Research Online to be in breach of UK law, please notify us by emailing eprints@whiterose.ac.uk including the URL of the record and the reason for the withdrawal request.





Figure 1. Study area



Figure 2. Land use of study area

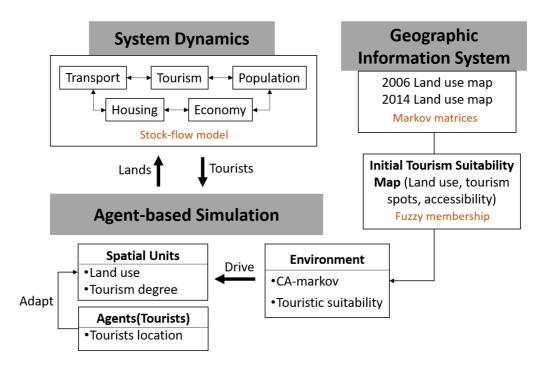


Figure 3. The Framework of study

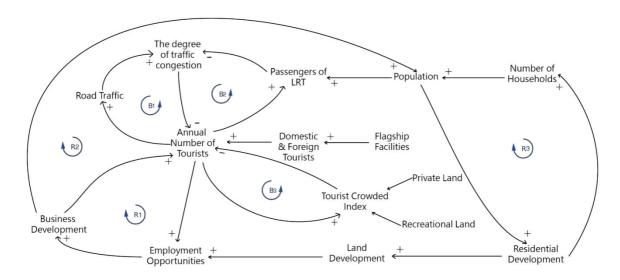


Figure 4. Causal loop diagram

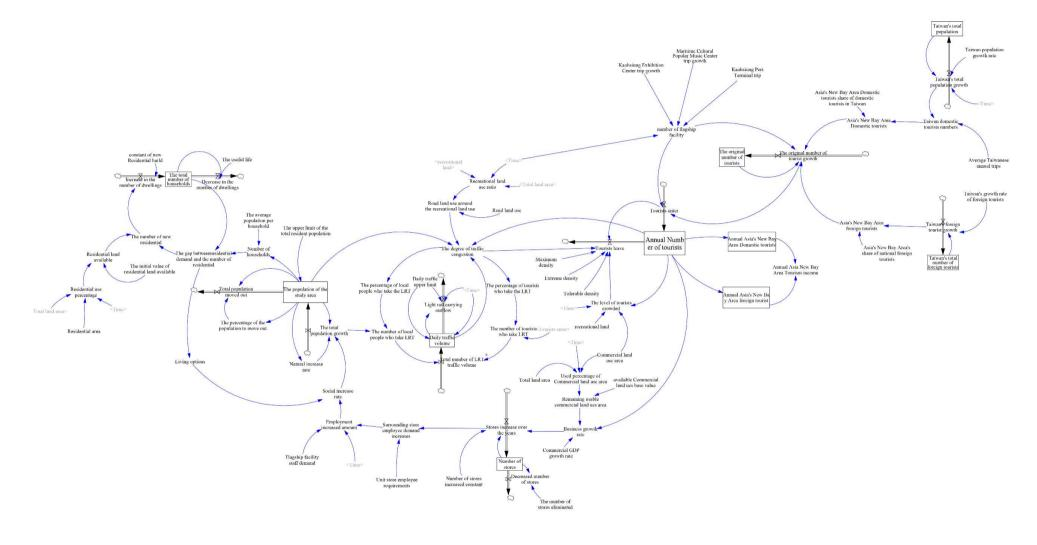


Figure 5. Stock and Flow Diagram for Asia New Bay Area LRT scheme

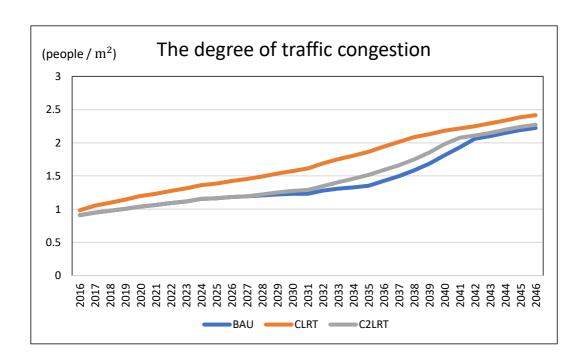


Figure 6. Estimated annual number of tourists

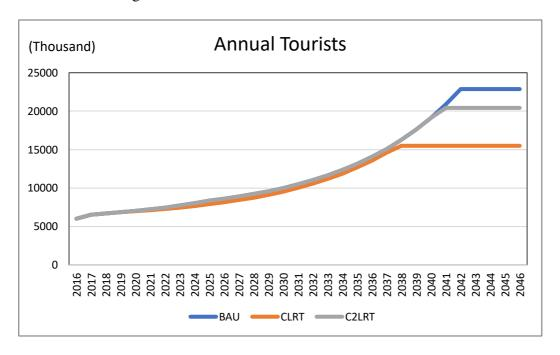


Figure 7. The annual degree of traffic congestion

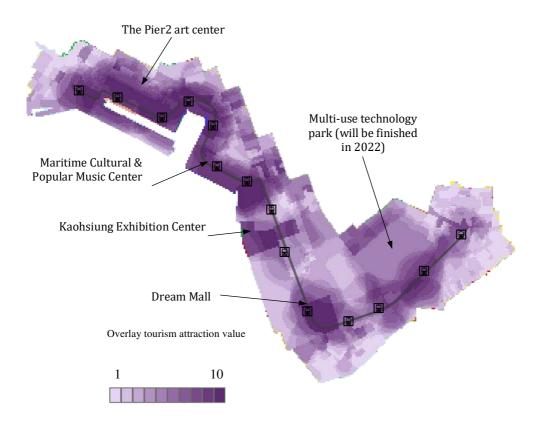


Figure 8. Touristic suitability map

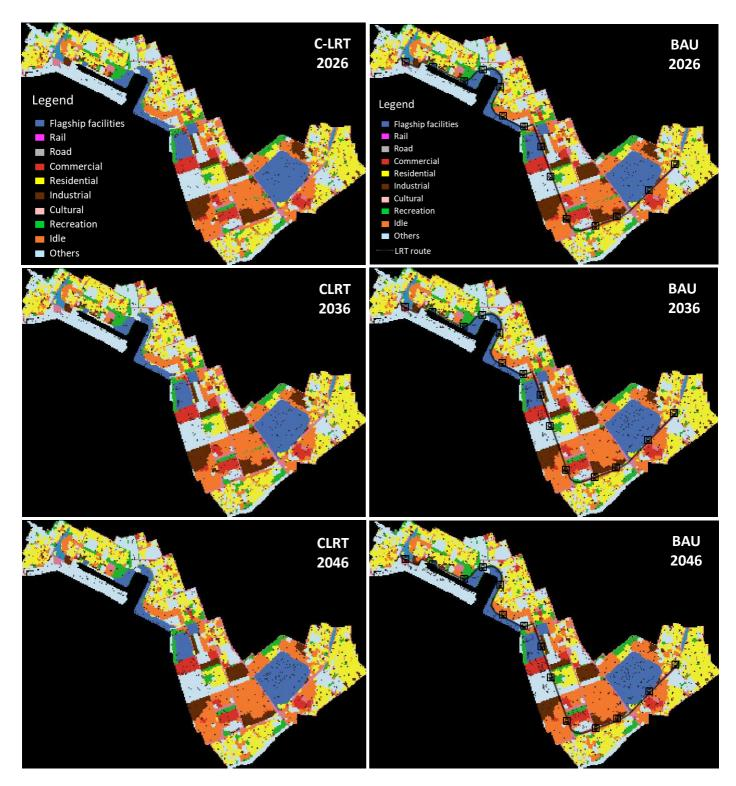


Figure 9. Simulated land use and tourists in 2026, 2036 and 2046 (Left: CLRT, Right: BAU)