

This is a repository copy of How Well Does Western Environmental Theory Explain Crime in the Arabian Context? The Case Study of Riyadh, Saudi Arabia.

White Rose Research Online URL for this paper: http://eprints.whiterose.ac.uk/116588/

Version: Accepted Version

#### Article:

Alotaibi, NI, Evans, AJ orcid.org/0000-0002-3524-1571, Heppenstall, AJ orcid.org/0000-0002-0663-3437 et al. (1 more author) (2019) How Well Does Western Environmental Theory Explain Crime in the Arabian Context? The Case Study of Riyadh, Saudi Arabia. International Criminal Justice Review, 29 (1). pp. 5-32. ISSN 1057-5677

https://doi.org/10.1177/1057567717709497

© 2017 Georgia State University. This is an author produced version of a paper published in International Criminal Justice Review. Uploaded in accordance with the publisher's self-archiving policy.

## Reuse

Items deposited in White Rose Research Online are protected by copyright, with all rights reserved unless indicated otherwise. They may be downloaded and/or printed for private study, or other acts as permitted by national copyright laws. The publisher or other rights holders may allow further reproduction and re-use of the full text version. This is indicated by the licence information on the White Rose Research Online record for the item.

#### **Takedown**

If you consider content in White Rose Research Online to be in breach of UK law, please notify us by emailing eprints@whiterose.ac.uk including the URL of the record and the reason for the withdrawal request.



How Well Does Western Environmental Theory Explain Crime in the Arabian Context? The Case Study of Riyadh, Saudi Arabia

Nawaf I. Alotaibi, Andrew J. Evans, Alison J. Heppenstall, Nicolas S. Malleson

Abstract— Crime within Arabic countries is significantly different from Western crime in type, frequency, and motivation. For example, Motor vehicle theft (MVT) has constituted the largest proportion of property crime incidents in Saudi Arabia (SA) for decades. This is in stark contrast to Western countries where burglary and street theft dominate. Environmental criminology theories, such as Routine Activity and Crime Pattern Theory, have the potential to help to investigate Arabic crime. However, there is no research that has sought to evaluate the validity of these theories within such a different cultural context. This paper represents a first step in addressing this substantial research gap, taking MVT within SA as a case study. We evaluate previous MVT studies using an environmental criminology approach with a critical view to applying environmental criminology to an Arabic context. The paper identifies a range of key features in SA that are different from typical Western contexts. These differences could limit the appropriateness of existing methodologies used to apply environmental criminology. The study also reveals that the methodologies associated with traditional environmental crime theory need adjusting more generally when working with MVT, not least to account for shifts in the location of opportunities for crime with time.

Key Words: Routine activity theory; Crime pattern theory; Motor vehicle Theft; Saudi Arabia

#### 1. Introduction

Crime within Arabic countries is significantly different from Western crime in type, frequency, and motivation. Western commentators often concentrate on the difference in crime types, focusing on religious crimes, associated policing organisations, and cultural ramifications. However, the day-to-day experience of crime events inside most Arabic countries is vastly more centred on crimes that are common to both cultures and handled by standard policing. Even within this area of overlap there are significant differences in modus operandi, spatial and temporal distributions, and socioeconomic drivers. Standard environmental criminology theories, such as Routine Activity and Crime Pattern Theory, have the potential to help investigate such crime, as elsewhere. However, the Western context in which these theories originated is substantially different from the Arabian context, and there is no research that has sought to evaluate the validity of these theories within such a different cultural context. This paper represents a first step in addressing this substantial research gap.

Here we take Saudi Arabia as a case study, although we recognise that there will be large cultural variations within Arabic countries. However, as a stable and flourishing country with a religious society, heavily oil-based socio-economic system, and a desert climate, Saudi Arabia presents a series of themes which play out to a greater or lesser extent across the Arab world, and provides an informative exemplar of the differences with Western culture that might play a role when trying to understanding crime. Specifically, this paper utilises motor vehicle theft (MVT) as a lens through which to examine

the applicability of Western environmental criminology theory. MVT is especially pertinent as it has constituted the largest proportion of property crime incidents in Saudi Arabia (SA) for decades. This is in stark contrast to Western countries where burglary and street theft dominate, and where these crimes have had an important role in the development of environmental criminology. For example, in the US in 2015, larceny-theft accounted for 71.4% of property crimes, followed by burglary (20%), with motor vehicle theft making up about 9% of property crimes (FBI, 2016). Meanwhile, in England and Wales, criminal damage accounted for the largest component of property crime in 2010, at about 24%, with burglary accounting for nearly 18% and motor vehicle theft only 3.7% (Office for National Statistics, 2012). In Canada, in 2006, theft amounting to \$5000 or below accounted for 52% of property crimes, whereas motor vehicle theft accounted for 13.6% and burglary 21.4% (Silver, 2007). The specific case study area chosen is Riyadh, the capital of Saudi Arabia.

Over the last two decades, motor vehicle theft (MVT) has accounted for the largest proportion of property crime incidents in Saudi Arabia (SA). A study by Alwelaie (1993) indicated that the MVT in SA made up 24.7% of all property crimes between 1985 to 1990 (1406 to 1411H under the Islamic Hijri calendari) and rises dramatically to 31% by 1435 H (≈ 2014) (Ministry of Interior, 2015). In 2015, despite a reduction in most property crimes, MVT increased to account for 34% of property crimes by 1436 H (≈2015) (Ministry of Interior, 2016). In the capital city, Riyadh, MVT accounted for 48.2% of all property crimes between 1430H and 1434H (2009 and 2013) (Police Department in Riyadh, 2014).

Despite the clear evidence that SA suffers from a MVT problem, few studies have attempted to tease out its causality. This lack of research into the patterns and causes of crime is not just limited to MVT; the research literature offers few insights into the causation of any forms of crime in SA. The few papers on Saudi Arabian crime that have been published focus on the occurrence of crime from a geographical perspective, but generally do not engage with the associated theoretical explanatory frameworks. In addition, they struggle in the face of poor previous data availability, with consequential limited quantitative analyses (Al-Khalifah, 1997; Aldawsari, 1997; AlMarzougi, Al-Ghamdi, & Alsyad, 1986; Almatrafi, 2005; Alwelaie, 1993; Mahya, 2003). In short, they lack the appropriate contextualisation or data that would be needed to apply a Western criminology theory to this very different geographical, cultural and social context.

However, crime theory and explanation are important, especially for intelligent, practical policing. In the absence of understanding, policing becomes purely reactive rather than pre-emptive. Globally, many crime prevention strategies have been designed based on crime analysis research, which in turn is backed by theories from environmental criminology and similar disciplines (Paynich & Hill, 2011). Typically, these theories have been constructed from research undertaken in "Western" countries. For example, Routine Activity Theory was formulated from work in the US (Cohen & Felson, 1979) and Crime Pattern Theory from work in Canada (P. J. Brantingham & Brantingham, 1993). Within this paper we refer to "Western countries" as those that share similar cultural ideals and traditions to Europe, for example US, Canada and Australia. Given its dominance within the field, we focus

predominantly on literature emerging from the U.S and Canada, with some relevant UK and Australian studies. It is beyond the scope of the paper to encompass other Western literature, though this may form future work.

The main aim of this paper is to explore the extent to which the concepts of Routine Activity and Crime Pattern Theories can be applied outside of their original contexts in a very different geographical and social context. To achieve this aim, in Section 2 we first present an overview of the Routine Activity and Crime Pattern Theories and highlight the context within which they were originally formulated. Following this we briefly review Western MVT studies contextualised within the theoretical frameworks. Section 3 discusses the social differences, environmental contexts, and legal circumstances that distinguish Saudi Arabian and Western contexts. Section 4 critically reviews the previous work on MVT in Saudi Arabia; highlighting a relative lack of relevant previous literature to draw on. Finally, we discuss how different contexts between the two environments could limit the appropriateness of these theories in the context of SA in Section 5. The paper concludes with thoughts and suggestions about how to reconcile Western criminology theory to a non-Western context in Section 6.

# 2. Environmental Criminology and Motor Vehicle Theft

Environmental criminology focuses on the context surrounding a crime occurrence, such as offender and victim characteristics, the physical surroundings, and spatio-temporal aspects (Brantingham and Brantingham, 2008, Boba, 2005, Chainey and Ratcliffe, 2005). In environmental criminology, socioeconomic and demographic characteristics are important

from the point of view of representing the location of (some) people involved in (some) crimes. It is not, generally, a field that gives a detailed understanding of the life-stages and drivers of individual criminals. From an environmental criminology perspective, a crime event is the result of complex interactions between human behaviour and the environment (Wortley and Mazerolle, 2008). Theories such as Routine Activity Theory and Crime Pattern Theory seek to explain how opportunities exist and come together for crime to occur (Boba, 2005). This is particularly relevant for the study of motor vehicle theft. In the following sections, we attempt to explain the socioeconomic and environmental conditions that were present during the formulation of Routine Activity Theory and Crime Pattern Theory in order to provide the basis for considering the application of these theories to the Saudi Arabian context.

# 2.1. Routine Activity Theory

The core component of Routine Activity Theory (RAT) is that crime is more likely to occur if there is a motivated offender who finds a suitable target (victim) with no capable guardian (Cohen and Felson, 1979). The three components must come together in place and time with the presence of appropriate situational conditions, such as physical features and social factors, to facilitate a crime (Felson, 1986). The following figure summarises how this theory was derived in order to allow for a critique of these mechanisms in an Arabian context in Section 5.

## **INSERT FIGURE 1 ABOUT HERE**

The application of RAT focuses predominantly on burglary. For example, it proposes that the increase in burglaries during the daytime can be

explained by the changing routine activity patterns of victims – when people go to work they leave their homes (and many suitable targets) without a capable guardian (Cohen & Felson, 1979). When the theory was first developed, it used four types of crime to test its ideas. Specifically, data for forcible rape, aggravated assault, robbery and burglary that occurred in the US in 1973 were evaluated. These crimes were statistically significant and correlated to household activity rates, supporting the theory that routine activities influence crime rates. Motor vehicle theft, however, was excluded from the analysis because it was highly correlated with the other predictors variables (Cohen and Felson, 1979). This, in itself, has interesting implications for the empirical analysis of RAT in SA, as Section 6 will discuss.

# 2.2. Crime Pattern Theory

Crime Pattern Theory (CPT) was introduced by P. J. Brantingham and Brantingham (1993) in Canada, and was derived by combining aspects of theories that had already been proposed, such as Routine Activities Theory, Rational Choice Theory, and the Geometry of Crime Theory (P. L. Brantingham & Brantingham, 1981). CPT attempts to show how the complexity of the crime occurrence process, which starts from individual offenders taking decisions in daily life, creates a crime template that influences the potential offender's readiness to commit an offence(P. L. Brantingham, Wuschke, Frank, & Brantingham, 2011). The decision to commit a crime is influenced by triggering events, with the potential offender searching for suitable targets against an environmental backcloth (P. J. Brantingham & Brantingham, 1993, 2008; P. L. Brantingham et al., 2011).

Based on this theory, if the daily activities of the potential offender intersect in a place with a likely target, then a crime is more likely to occur (P. J. Brantingham & Brantingham, 2008). Table (1) represents the main concepts of crime pattern theory.

## **INSERT TABLE 1 ABOUT HERE**

# 2.3. Existing MVT Studies in Western Countries

How have these theories been applied to MVT in the West? In general, few studies have been conducted on this type of crime in western countries compared to other major crimes (Fleming, Brantingham, & Brantingham, 1994; Lockwood, 2012; Suresh & Tewksbury, 2013; Walsh & Taylor, 2007a), particularly in respect to the spatial patterns of MVT (Lu, 2006; Piza, Feng, Kennedy, & Caplan, 2016). We have reviewed the major studies in this area (Andresen, 2006; Copes, 1999; Henry & Bryan, 2000; Kennedy & Forde, 1990; Lu, 2006; Messner & Blau, 1987; Rengert, 1997; Rice & Smith, 2002; Roberts & Block, 2012; Walsh & Taylor, 2007b), and in Table 2 endeavour to pull out those elements that utilise the same variables as the above theoretical frameworks.

Twelve factors were identified and classified based on their statistical relationships to MVT—whether positive, negative or neutral. Critically, however, in the case of some factors the literature reveals contradictory results. These become important when examining the Saudi Arabian context in Section 5, so we detail a number of these here.

## **INSERT TABLE 2 ABOUT HERE**

There is a contradiction in the findings on the relationship between MVT and the size of the youth population: Copes (1991) found a negative relationship, whereas most others point to a positive relationship (Andresen, 2006; Roberts & Block, 2012). This is most likely due to co-linearity with other variables and dependent on, for example, socioeconomic status. In themselves young people may be less likely to have cars, but more likely to be offenders, and the balance is likely to rest on nuanced experiences of poverty. However, there are other issues where contradictions could reside. Recording issues or subsampling may have an effect. MVT can generally be divided into temporary MVT ("joyriding" theft for fun or travel) or permanent (theft for sale) thefts, and in some cases these are archived differently. For example, permanent MVTs can be recorded out of MVT datasets as burglaries where cars are stolen as part of so-called "Hanoi" burglaries burglaries for car keys where the car is specifically targeted. Roberts and Block (2012) and Tremblay, Clermont, and Cusson (1994) highlight that offenders who commit temporary MVT tend to target available vehicles that are easy to steal and located close to where the offenders live. This matches the profile of younger criminals discussed by Eck and Weisburd (1995), who suggest that criminals in their early years may tend to commit crimes near to their own residence, and that this might reverse for older criminals. Permanent MVT offenders certainly tend to be older adults and more professional at choosing their targets (Roberts & Block, 2012). Sample biases by crime type in MVT datasets will therefore align with age biases, with crimes by the more experienced being biased out of such datasets. A further explanation for contradictions in determining the effect of the number of local young people is that their influence may move and change with time. For example, the link between youth and crime may be notable in the places where young people live during sleeping hours, when young people stay home, whereas during the daytime and evening the links are more likely to be seen in places where young people are attracted.

Furthermore, there are contradictory results in the relationship between MVT and ethnic heterogeneity. This may be due to the different methods used in each study for measuring racial/ethnic heterogeneity within the studied areas. Again, the relationship between crime and the ethnic makeup of a population is likely to be strongly dependent on additional factors that play out negatively and positively with ethnicity. A number of the studies (Andresen, 2006; Rice & Smith, 2002; Sallybanks & Brown, 1999; Walsh & Taylor, 2007b) mentioned in Table 2 used high ethnic/racial heterogeneity as a measure of social disorganisation. Hipp (2007), for example, suggested that high racial/ethnic heterogeneity contributes to reducing the levels of surveillance and guardianship in a community, consequently increasing crime rates within these areas. Equally, it is clear from Table 2 that ethnic diversity can decrease crime rates, implying either reduced offending or increased guardianship. There are a variety of methods one might use for measuring ethnic heterogeneity and the effect of mixed social groups on community cohesion, such as the ratio of different ethnic groups (Rice & Smith, 2002; Walsh & Taylor, 2007a) or the percentage of immigrants to total population (Andresen, 2006), and it is possible different metrics will reveal different underlying processes. However, it seems likely that, on its own, ethnicity is very unlikely to pick up the nuanced relationship between social, ethnic, and

economic mixing and community cohesion in every circumstance, even if it is a good proxy in many.

Hannon and DeFronzo (1998) found that the average income variable was significantly and positively correlated with MVT rates for a sample of large metropolitan counties in the U.S. They explained that this finding could be the result of the high availability of suitable targets in areas with higher incomes. This seems in agreement with a principle hypothesis of Routine Activity Theory, which states that areas with relatively higher household incomes will experience higher property crime rates due to the availability of suitable targets (Hipp, 2007). However, a high family income might also be associated with higher values of the cars that have superior security systems, hence increasing the level of guardianship (Roberts & Block, 2012). Consequently, it might be expected that higher household incomes will have a negative association with MVT rates. This is a finding that has been reported in several studies (Harlow, 1988; Kennedy & Forde, 1990; Roberts & Block, 2012; Walsh & Taylor, 2007a).

A major concern of CPT is the factors of the built environment that work as crime attractors and generators (Andresen, Brantingham, & Kinney, 2010; Weisburd, Groff, & Yang, 2011). Table 4 shows crime studies that highlight the effect of a number of environmental variables on the occurrence of MVT incidents in Western countries.

## **INSERT TABLE 3 ABOUT HERE**

From Table 3, we can see that crime studies are consistent in reporting the influence of environmental features on MVT. However, there are some

discrepancies. For example, Weisel, Smith, Garson, Pavlichev, and Wartell (2006) found that car dealerships and rental agencies exhibited a high frequency of MVTs amongst business locations in very rural areas in the U.S. On the other hand, Canadian statistics from 2007 on MVT showed that car dealerships and car rental agencies had a very low percentage of motor vehicle theft incidents, accounting for only 1% of all auto thefts in Canada (Dauvergne, 2008). This rather contradictory result may be due to the type of area studied. The Weisel et al. analysis was conducted in very rural areas in the U.S which often have lower MVT rates compared to urban areas (Clarke, 2002; Sallybanks & Brown, 1999). It also suggested that business areas exhibited the highest MVT rates, which contradicts a wide range of research that reported residential areas to have the highest MVT rates. Several studies (Clarke & Mayhew, 1994; Fleming et al., 1994; McCormick, Plecas, & Cohen, 2007; U.S. Department of Justice, 2000; Weisel et al., 2006) have found that the highest frequency of MVT incidents occurred near the home of the vehicle's owner.

# 3. Comparing the Saudi Arabian Context to Typical 'Western' Contexts

SA has a range of key features that make it substantially different from typical Western contexts. This section attempts to identify these regional differences in order to discuss their effects on the applicability of Routine Activity Theory and Crime Pattern Theory later. Here we focus on the UK and US in our definition of 'Western', but most of the relationships hold across Western Europe and other industrialised countries. Future work might use a

more nuanced definition of 'Western', but this is beyond the scope of this paper.

# 3.1. Socio-Demographics

The demographic structure of SA differs in a number of respects from the West. Firstly, the majority of Saudi's population are young. About 70% of the population was under 29 years old in 2007 (Central Department of Statistics and Information, 2008a), while approximately 38% of the UK's population was under 30 years old in 2008 (Office for National Statistics, 2009) and in the US, about 40% of the population was under 29 years old in 2010 (United States Census Bureau, 2015). The Saudi population aged between 5 and 24 is the largest cohort, and as population becomes older, the size of the age cohorts decrease. In contrast, the largest age cohorts in the US and UK are aged between 30 and 55.

SA has a larger proportion of foreigners who come to the country to work; they constituted 30% of the population in 2007, making up nearly 55% of the labour force (Central Department of Statistics and Information, 2008b). Furthermore, 70% of non-Saudis are male and the majority of them are aged between 29 and 39 (Central Department of Statistics and Information, 2007). Hence, the percentage of males in SA is 57% of the total population (Central Department of Statistics and Information, 2010). In contrast, the gender balance in the US and UK is more balanced at 49.1% and 50.8% respectively (Howden & Meyer, 2010; Office for National Statistics, 2015).

In SA, the proportion of females in the labour force is very low in comparison to Western countries. The percentage of females in the labour

force was only 14.3% in 2011, while in the UK and the US in 2011, females accounted for 46.1% and 46% respectively (The World Bank, 2016). Furthermore, in 2009, just 11% of married women were in the labour force in the SA (Central Department of Statistics and Information, 2009), whilst in the UK and US the percentages were 72% in 2013 (Office for National Statistics, 2013) and 69.1% in 2011 (U.S.Bureau of Labor Statistics, 2013) respectively. Moreover, the average family size in SA was about six people in 2012 (Central Department of Statistics and Information, 2012) compared to 3.14 people in the US in 2010 (Lofquist, Lugaila, O'Connell, & Feliz, 2012), 2.3 people in the UK in 2012 (Compton, 2013), and 2.9 people in Canada in 2011. In Western countries, it is more common for people to live singly; young males and females often leave the parental home at about 20 years old (Office for National Statistics, 2014; Reher, 1998) which can weaken family ties (Reher, 1998). In contrast, Saudi families tend to live together (Qari, Balobaid, Rawashdeh, & Al-Sayed, 2013).

Although there are substantial socio-demographic differences between SA and Western counties, there are some similarities. Most relevant here is that the average number of vehicles per household is similar in SA, the US and the UK: 1.7 in 2010, 1.8 in 2013, and 1.2 in 2011 respectively in SA (Central Department of Statistics and Information, 2010; Feng & Luo, 2016; White, 2012).

## 3.2. Legal Systems

An important legal distinction is that SA adapts and implements Sharia (Islamic law) for all legislations and regulations, including criminal justice (Ali, 1985). Sharia is taken from the Muslim holy book 'Quran' and from 'the

sayings, actions and approvals of the Prophet Muhammad' called 'Sunnah' (Aasi, 2003,p.727). Islamic law (Sharia) aims to preserve the five basic needs of the individual: maintaining religion; maintaining the soul; maintaining the mind; maintaining descendants and morals; and maintaining property (Al-Bashar, 2001). Crime in Islamic law can be defined as a series of prohibitions that God has enjoined (Ḥumayd, 1979).

Since SA implements Sharia law, there are differences in legal systems when compared to Western countries. In the West, some acts are classified as legal but would be illegal under the Sharia, and vice versa. For example, same sex-marriage is allowed by law in the US (2004) and England and Wales (2014) (Freedom To Marry, 2016). In contrast, homosexuality is still illegal in SA. Furthermore, drinking alcohol, which is illegal and punishable by law in SA (Sa'ud, 1984), is legal (albeit regulated) in other countries. As another example, polygamy is legal in SA and illegal in the US and the UK. Therefore, these differences in criminal justice lead to variations in crime rates between countries, particularly for certain types of crimes, such as crimes against morals, religion and beliefs.

Driving regulations present some substantial differences and are particularly important for this study. According to Saudi traffic legislation, women are not allowed to drive. For clarity, it is worth detailing that women found to be driving cars would not be considered to have stolen them: it is formally the crime of driving without a licence. There is the potential for women to steal cars, but in practice young males have been reported to account for the vast majority of MVT (McCaghy, Giordano, & Henson, 1977;

Roberts & Block, 2012). Hence, females do not make up a numerically significant element of offenders, and the population can be taken as male when examining offender behaviour.

# 3.3. Weekly Routines

The Hijri calendar (H) is the official calendar in SA. It is based on cycles of the lunar phase. Until July 2013, Thursday and Friday were the official weekend days in SA, after which the system switched to Fridays and Saturdays. This presents problems (and opportunities) for crime analysis work that explores weekly trends across this period, but such issues are not relevant here. The working day is usually 7 hours; from 7:30 a.m. until 2:30 p.m. In Saudi Arabia, as in many Muslim countries, there are specific days and months that have religious significance for Muslims. The most popular religious times are Ramadan, which is the ninth month of the Hijri calendar; Eid Alfater, which comes after Ramadan month ends; and Dhu Al-Hijjah, which is the last month of the Hijri calendar. As with religious and/or cultural holidays in other countries, these have a substantial impact on the routines of residence and hence the occurrence of crimes. There is strong empirical evidence for this in SA. For example, during Ramadan the working hours change from eight hours to six, and run from 10 am through to 3 pm as fasting during the day and general celebrations make for busier social lives in the evenings. Traffic volume can be used to illustrate the patterns of daily activities. Figure 2 illustrates the considerable differences in traffic volumes during the month of Ramadan for Riyadh in 2011 compared to normal days.

## **INSERT FIGURE 2 ABOUT HERE**

An additional factor to routine activities is that religious obligations influence traffic. For example, Friday prayers occur in the mid-afternoon, and these prayers must be performed in a mosque. Consequently, this activity generates two patterns: (1) traffic going to the mosques and (2) traffic going from the mosques to homes or other places. However, it is worth noting that there are some people who walk to mosques, and there are others, such as some foreign workers, who are non-Muslims and therefore do not attend Mosques. Nevertheless, it is expected that this activity will substantially influence the Friday traffic patterns.

Figures 3 and 4 show traffic volumes for the US and UK and illustrate that the trends are similar in the two countries. The highest traffic volumes during periods of commuting are in the morning between 6 am and 8am and the evening between 4 pm and 5pm. Then the traffic decreases noticeably from 6 pm to reach the lowest levels in the early morning. This coincides with traditional working hours: Monday to Friday, approximately 9 am to 5 pm. These patterns of traffic volumes clearly indicate that Saudi daily patterns of activities are different from those for the British and Americans. For example, by comparing traffic patterns, people in SA tend to do some activities using vehicles during the evening time as the traffic volume is high until 9 pm, whereas in the UK and US during the working days the traffic patterns show only high traffic volumes during the commuting periods. This may suggest that most people tend to stay at home in the evening or at least they are not using vehicles for their activities. Note, also, that the diurnal double-peak is not present in the SA data – SA traffic peaks quickly and remains high throughout the day, perhaps reflecting the lack of public transport, which in the UK and

US could be used by the economically inactive during non-commuting periods thereby reducing counts of individual vehicles during these times.

### **INSERT FIGURE 3 ABOUT HERE**

## **INSERT FIGURE 4 ABOUT HERE**

SA and Western countries differ not only in these socioeconomic factors but also in the physical environment. For example, vehicles are the main form of transportation in SA due to the lack of bus and train systems within its cities. This goes some degree to explaining the considerable gridlock that develops across the city during the day. It is worth noting that in Riyadh, the capital city; there is a large Metro rail system currently under construction. Another difference between the built environments is the architecture. In SA, a house is more likely to be surrounded by a walled-in courtyard, with the wall at least two meters high for privacy (See Figure 5).

## **INSERT FIGURE 5 ABOUT HERE**

These differences between the two environments will have a significant effect on crime statistics, as discussed in Section 5.

## 4. Crime in Saudi Arabia

## 4.1. Criminology Studies in Saudi Arabia

Over the last two decades, rates of recorded crime have increased in Saudi Arabia (SA). Official Saudi statistics indicate that crime reported in 1413H (1992) was 229,864 incidents (1361 crimes per 100,000 population) reaching 454,304 incidents (1476 crimes per 100,000 population) in 1434H (2013) (Ministry of the Interior, 2014). This is an increase of nearly 11%.

Despite this increase, the rate of crime incidents in SA is still considered to be relatively low in comparison to other countries. For example, according to the United Nations' Surveys on Crime Trends and the Operations of Criminal Justice Systems in 2010, several types of crime in SA were classified as having the lowest rates in comparison to other countries, including burglary (in 2002), robbery (in 2000), assault (in 2002), and kidnapping (in 2002) (Harrendorf, Heiskanen, & Malby, 2010) – although it is important to recognise that some of these differences might be partly an artefact of differences in national legal systems or in reporting/recording practice. Nevertheless, the definition of MVT crime varies little internationally, and in SA it was classified as medium rate in 2002 (Harrendorf et al., 2010).

Yet little research on Saudi Arabia has attempted to understand this problem from the perspective of the geography of crime. This scarcity of research has been pointed out by a number of researchers (Al-Bashari, 1999; Almatrafi, 2005; Alwelaie, 1993). Al-Bashari (1999) indicated that this scarcity could be attributed to the difficulties that researchers face in gathering data about crime. The available literature on the geography of crime that has emerged from SA suffers from the absence of a wide range of significant data elements in general and those that focus on MVT specifically. The following sections will critique the available literature, highlighting the importance of research that is well grounded in sound theoretical perspectives.

Existing studies in SA have been primarily focused on the characteristics of offenders rather than victims, the geographical location of crime incidents or its surrounding factors. Little research on SA has attempted

to understand this problem from the perspective of geography (i.e. by considering the spatial patterns of offending as well as other factors). This is despite the fact that there is no a priori reason why either the sociogeographics or urban forms/dynamics within the area should encourage us to hope that Western crime geographies can be assumed to play out in SA or the Arab World more generally. Table 4 summarises the few relevant studies that are available. There are a number of limitations and weaknesses with the current state of the research field, which are important to consider. They will be summarized in the following paragraphs.

## **INSERT TABLE 4 ABOUT HERE**

A major criticism of Alwelaie (1993) is the lack of theoretical contextualisation for examining variables that influence each type of theft crime. The regression model could explain only 23% of the variations of MVT using the land use variables. This weak model result suggests key explanatory variables in the environmental backcloth were missing from the analysis and/or the underlying population at risk was problematic. The latter issue certainly plays out in the study as the denominator used to calculate rates was resident population, and this only acts as a proxy for the real population of potential victims (the volume of available cars: Weisel et al., 2006; Ceccato et al., 2002) at certain times of day. A further limitation of Alwelaie (1993) is that, despite attempting to examine the relationship between different types of theft crime and land use characteristics for each district, the study did not show the locations where the types of land use influence different types of theft rates over the study area.

Although Al-Khalifah's (1997) work is one of the most comprehensive for crimes carried out in Riyadh (the capital of SA), it too generates only a weak explanatory model for crime. The author examined the relationship between 27 independent variables and property crime rates, and found only one variable (the percentage of households who were foreign workers) that was statistically significant. The model explained only 10% of crime theft in Riyadh. In part, this is because the study aggregated all property crimes, though underlying this issue is the fact that, in spite of introducing a number of criminology theories — e.g. Anomie Theory, Cultural Conflict Theory, Social Disorganisation, and Opportunity Theory — the study ultimately does not use crime theory to conceptualise the model. A more developed theoretical framework would have dictated against aggregating all property crimes into a single measure as the important variations in motivational and contextual factors that are present in different types of property crime would have been more apparent.

This aggregation issue, which disguises the nuances in the crime system, is also seen in the study by Aldawsari (1997). In addition, it focuses solely on the characteristics of prisoners rather than the surrounding environmental and victim contexts. Aggregation, though spatial rather than between variables, is also an issue with Al-Kharif (1998), who explored occurrences of different types of crime in 58 Saudi cities for the period 1407H (1986) to 1413H (1992). His study was carried out at a macro-analytic level that ultimately masked key spatial scales of variation likely in crime systems.

In view of all that has been mentioned so far, it is apparent that these

existing studies on the geography of crime in SA to date suffer from limitations in terms of the particular theoretical perspective applied, data used, and methods adapted.

## 4.2. MVT Studies in Saudi Arabia

A small number of studies analyse MVT specifically. These are primarily concerned with the characteristics of incarcerated offenders and are outlined in Table 5. They are typically based on interviewing convicted car thieves. Unfortunately, this population is likely to be at best of dubious representativeness, and at worst biased. The population within prisons is likely to be a small sample of the overall MVT offender population and the proportion of arrested car thieves varies according to the police effort (Boba, 2005). Perhaps most critically, MVT has been reported to have a very low clearance rate. For example, in the US, only 11.9 % of motor vehicle thefts were cleared by arrest or exceptional means (Federal Bureau of Investigation, 2012a). In SA, the percentage of arrests for car theft during the period 1990 to 1992 was 6% (Al-Kharif, 1998), and 11.6% of the total reported MVT was in the Riyadh region in 2013 (Police Department in Riyadh, 2014). This would not matter if the sample was representative; however, Bryant (2012) has pointed out that the very low clearance for MVT leads to difficulty in identifying the characteristics of car thieves and generalising the results yielded from the sample taken from arrestees could be misleading (Boba, 2005). Furthermore, the studies are based on sub-samples which are often selective. For example, Al-Qahtani (2008), Al-Otaibi (2002) and Al-Shaheen (1996) interviewed car thieves who were juveniles, but not those who were older.

## **INSERT TABLE 5 ABOUT HERE**

In conclusion, it is clear from the literature reviewed herein that most studies analysing crime in SA, and in particular MVT, have primarily focused on the characteristics of offenders. There will be a range of significant elements contributing to motor vehicle theft spatial patterns that the current literature does not address. Obviously, these should be further examined and appropriately studied with a grounding in the theoretical frameworks developed within environmental criminology. Therefore, the following sections will evaluate whether Routine Activity and Crime Pattern Theory can be applied to explain MVT in SA, or if reformulating some essential aspects of these theories is required.

# 5. How Might Differences Between Two Environments Influence the Applicability of Routine Activity and Crime Pattern Theories?

Empirical tests relating to Routine Activity Theory and Crime Pattern Theory tend to focus more on burglary and robbery in the US and Canada (as discussed in Section 2). They utilise aggregate socio-demographic datasets to examine the risks associated with a given crime. Such studies generally do well in the West, where the theories were generated, but can the theories be so easily converted to socio-demographic aggregates in other cultures?

It seems likely that the crimes at the centre of such theories may not be universally important. Each crime differs from another in the nature of the offence (Cornish & Clarke, 2008), the type of victim/target, the modus operandi, the characteristics of place in which the crime occurred, the

consequences of crime, etc. Furthermore, there are variations in the spatial distribution of the patterns for each type of crime, and, thus, spatial relationships are different for each type of crime (Eck, Chainey, Cameron, & Wilson, 2005). Socio-economic and demographic factors may influence the occurrence of burglary, but they may be less key in, for example, crimes against religion, where protest and individual psychology are likely to be more critical.

The Saudi Arabian context differs substantially from the Western context in terms of individual behaviour, demographics, culture, society and climate. It would therefore be unsurprising if the crime rates and types of crimes committed also varied substantially from the Western experience. Routine Activity and Crime Pattern Theory were originally developed within a specific cultural, socio-economic, physical and legal environment, and challenges might arise when they are applied outside of the originating context.

# **5.1. Routine Activity Theory**

Routine Activity Theory argues that high levels of property crime, for example, are the result of certain social and economic conditions, not just because of the underlying socio-economic effect on offenders, but because of the opportunities those conditions create for crime. According to Cohen and Felson (1979), factors that can contribute to high levels of property crime include single adults living alone, females participating in the labour force, and a small household size, all of which results in the absence of capable guardians living in these homes during the day. These circumstances can

contribute towards higher levels of residential burglaries being carried out against these households. These conditions are somewhat less applicable in the Saudi Arabian context, because in SA the average family size is larger, the percentage of females in the labour force only 13.2% in 2011 (The World Bank, 2016), and only 11% of Saudi females who were married participated in the labour force in 2009 (Central Department of Statistics and Information, 2009). This does not just have an effect on the number of capable guardians within a home, but also around it. Felson and Clarke (1998) and Felson (1986) pointed out that capable guardians are likely to be persons such as housewives, but also neighbours. Taking this context altogether, these conditions mean there are more capable guardians present in Saudi Arabian households during the day.

To a degree, the low rates of burglary in SA fit this Routine Activity Theory picture. However, what appears to be seen in SA instead is a displacement of crime type, to MVT, but in ways that run contrary to Routine Activity Theory. Under standard RAT, we would expect car thefts to be low, because there are more guardians around in residential areas during the day, and work areas have high ambient populations during working hours. However, this would be to ignore two aspects of MVT. The first is the high mobility of the target. We argue that the element of capable guardians is difficult to measure for MVT using demographic variables, which can be seen in previous studies. For example, published studies on the effect of population density are not consistent. Andresen (2006) and (Copes, 1999) both explored capable guardians, but Andresen (2006) found no significant effect, while

is the relative risk associated with guardians. Given that during burglary in SA there is a high risk of being interrupted by a guardian in a complex and unfamiliar space (the victim's home), crime is displaced into MVT. In MVT, street areas that appear statistically to be of high guardianship often lack the necessary quick access and easy oversight associated with guardianship in the West, and the environment is one that is more familiar and open. The latter lowers the risk for offenders to be caught in the act, and, indeed, this is seen in the fact that many MVTs in SA are perpetrated in petrol stations and shops, where people often leave their keys in the ignition while paying. These are high guardianship / high interruption rate, but low risk of capture / easy opportunity areas. Furthermore, as indicated, the people who stay in houses in the West are expected to play a role in protecting the vehicles parked outside their homes.

This element of self-protection is a core aspect of Crime Prevention Through Environmental Design (CPTED) (Cozens, Saville, & Hillier, 2005) and the Opportunity, Target, Risk, Effort, and Payoff (OTREP) framework proposed by (Kapland, O'kane, Lavrakas, & Pesce, 1978). Both approaches emphasise how the owner of any place being able to see their surroundings works as natural surveillance, which can contribute to reducing the opportunity for crime in the surrounding area. This can incorporate the role of routine activity theory, whereby occupants of houses such as housewives serve as capable guardians (Felson, 1986). In SA, however, there are often high walls surrounding houses which means that homeowners are unable to see the street areas (see Figure 5). Thus, potential car thieves in SA may have a lower level of risk, as espoused by CPTED (Cozens et al., 2005) and

OTREP (Kapland et al., 1978). Therefore, occupants of houses in SA such as housewives are unable to play a role as capable guardians in preventing vehicle theft.

Little consideration has been given by both RAT and CPT to the setting of MVT occurrences, and few studies have attempted to contextualise MVT within the theoretical frameworks developed in environmental criminology. We could attribute this to the lower proportion of MVT compared to other property crimes in the West. According to Federal Bureau of Investigation (2012b) figures in 2012, larceny theft and burglary accounted for the highest rates (68.5% and 23% respectively) of all property crime, whereas MVT only accounted for 8% of property crimes. The lower home guardianship in the West, along with the shrinking of valuable goods to a portable size since the 1960s, favours burglary. In contrast, MVT targets have remained difficult to move and dispose of, and since the 1980s they have increasingly contained sophisticated security devices (P. J. Brantingham & Brantingham, 1993; Cohen, Felson, & Land, 1980; Farrell, Tilley, Tseloni, & Mailley, 2011; Webb, 1994). In the US, therefore, there has been a substantial reduction in MVT rates since the mid 1960s (Webb, 1994) in comparison to property crimes such as burglary (Cohen et al., 1980) – although it is worth highlighting that both have reduced (Van Dijk, Tseloni, & Farrell, 2012).

In addition to the spatiality of crime, the temporality of offences is culturally determined. Different community activities practised by different cultures will have an influence on the routine activities of different peoples. In turn, these activities will influence patterns of crime events that occur at different periods of the day, week and month. Both Routine Activity Theory

and Crime Pattern Theory suggest that there is a concentration of burglaries during the daytime when people go to work, and when guardians are not present at home. Both theories look at the role of work patterns, time of day, and crime occurrence. As discussed, Cohen and Felson (1979) argue that burglaries have increased with the proportion of married women entering the workforce and the number of people travelling to work generally. Therefore, studies of the patterns of crime in the West are generally predicated on the dichotomy between working and residential hours. However, two issues may limit the applicability of this argument in terms of actual temporal patterns of MVT in terms of routine activities of people in SA.

Firstly, even the West, MVT incidents are not generally centred on low-guardianship working-hour patterns like the occurrences of burglaries; a wide range of studies have shown that the highest number of MVT incidents occurred during the night (Clarke, 2002; Flowers, 2006b; Weisel et al., 2006) in the US, in the UK (Mirrlees-Black, Mayhew, & Percy, 1996), Canada (Fleming et al., 1994) and Australia (Henry & Bryan, 2000). In SA, the dominance of MVT and the issues of guardianship make for a more complex crime distribution than in areas where burglary dominates. Secondly, many of the events that move communities within SA are not related to work. For example, people attend mosques at certain times of the day for prayers during the week, and for more substantial periods during Friday prayer. The chart of traffic volume (Figure 2) shows that there is high traffic volume during the evening (outside working hours) because people in SA tend to do their shopping at night to avoid the hot weather of the daytime. We would expect

these activities to influence crime patterns and opportunities in SA in the same way that working and commuting patterns do in the West.

This paper is not the first to indicate the limitations of RAT in explaining certain crimes. Evidence shows that there is a tendency for the theory to be able to explain certain crimes, such as burglary, fairly well (Felson & Clarke, 1998), but it is limited when attempting to explain other crimes. For example, Miethe, Stafford, and Long (1987) show that Routine Activity Theory cannot adequately explain the occurrences of violent crime in comparison to its ability to explain and predict property crimes, since some violent crimes are the result of unplanned reactions. Furthermore, Yar (2005) finds that as a result of differences in context between cyber-crime and property crimes, for example, applying Routine Activity Theory when trying to explain cyber-crime has limitations. Nevertheless, applying RAT to alternative cultural settings highlights many of its difficulties, both in terms of theoretical applicability and practical use given the aggregate socio-demographic statistics generally collected by authorities. Most formal datasets are associated with residences, which is problematic when trying to understand the risk to movable objects and the risk associated with moving offenders, victims, and guardians. In the West, these formal datasets play to the dominance of property crimes, but in SA we see a disjunction between data and crime type.

## 5.2. Crime Pattern Theory

Crime Pattern Theory tries to explain how the opportunities available to the offender can vary over space and time. The readiness is based on the characteristics of the backcloth (P. J. Brantingham & Brantingham, 1993). For example, Crime Pattern Theory might consider the role of drinking alcohol as an influential factor on the readiness of offenders to commit crime, but also, more specifically, as a behaviour embedded in space – the locations of alcohol drinking becoming criminogenic areas. The theory highlights features of the built environment, such as pathways, wine bars, pubs, train stations and bus stops that work as nodes of concentration for crime. These are culturally dependent, and need determining separately for each culture. SA has very different built environment from that in Western countries. For example, it has no bars, train stations or bus systems working inside of its cities, and drinking alcohol is illegal. In addition, due to the desert climate conditions in SA, no paths are used for cycling or walking during the normal commute to work. Thus, the main means of transport in the country is the motor vehicle. Cultural differences and differences in the built environment between SA and Western countries will clearly, therefore, result in different patterns of criminogenic nodes and opportunities.

The different criminogenic patterns can be clearly seen in the journey taken to commit MVT. Motor vehicles are the main form of transport in SA, and consequently these vehicles are expected to be used by car thieves when travelling to commit vehicle theft. This will therefore affect the distance that offenders travel and also the time at which MVT offences are committed. Consequently, MVT in residential areas is not expected to be particularly common during working hours, as vehicles are taken to work. MVT will also be less common during evening times when people use vehicles to do activities, as can be seen from the traffic data (Figure 2). Thus, it is expected that, in SA, vehicle thefts, which occur near victims' homes, are most likely to

be limited to occurring during sleeping hours as vehicles are parked outside residents' homes, and car thieves feel that they are less likely to be seen during these hours.

This view can be supported by the findings of Al Angari (2002), who conducted interviews with a large sample of cars thieves in SA. Al Angari (2002) found that vehicles stolen while parked outside victims' houses accounted for fewer thefts than vehicles stolen while left unattended on the street with the engine running. Similarly, Al-Shaheen (1996) interviewed juveniles who committed car theft in Jeddah and Riyadh and found that most juveniles reported that they targeted unlocked cars with the keys in the ignition. Thus, in SA, it is expected that MVT is concentrated in residential areas where vehicles are more likely to be left unattended with the engine running, for example, when car owners are paying for groceries or petrol. In SA, grocery stores and petrol stations are common on streets in many residential neighbourhoods, and drivers in this desert climate frequently leave their vehicles running with the air conditioning on. The low concentration of vehicle thefts near the homes of car owners is in contrast to western countries, where MVT tends to occur in residential areas near the homes of car owners at night-time; in Canada (Fleming et al., 1994; McCormick et al., 2007), Sweden (Ceccato, Haining, & Signoretta, 2002), the U.S. (U.S. Department of Justice, 2000; Weisel et al., 2006) and the U.K. (Clarke & Mayhew, 1994). It is worth noting that future empirical work using data from SA will attempt to more strongly evidence some of these assertions.

Age is also a key factor that influences criminal mobility. This is supported by the ideas of Eck and Weisburd (1995), who suggest that

criminals in their early years may tend to commit crimes near their own residences, which might be the reverse for older criminals. The majority of the SA population are young, which is in contrast to the structure of populations in the US and UK (see Section 3.1). Consequently, patterns of MVT in SA could differ from the West for two reasons. Firstly, the young population of SA means offenders are, on average, more likely to commit MVT in places where they live, during dark hours when vehicles are parked outside with little surveillance. Secondly, offenders are more likely to commit vehicle theft in places where they are attracted to node activities.

Different characteristics that emerge in the context of crime are explored by David and Scott (1973). In their study they compare juvenile delinquency in two cities, one in the US and the other in Argentina. Both cities had similar socio-economic, demographic and climate characteristics, but were substantially different in their built environments. David and Scott (1973) found that each city is dominated by certain types of crimes, and these crimes differ from each other. They conclude that these differences have arisen because of differences in the built environment. However, SA is not only different from western countries in terms of built environment, but, as discussed above, in its ethnic, climate, culture, socioeconomic and demographic conditions also.

The CPT tends to focus on the presence of activity nodes in explaining crimes; these nodes attract offenders and victims to the same locations. However, the dominance of MVT in SA complicates this picture: crimes tend to occur not at the end point where victims are, but where the target cars are.

They also take place not at high activity times, but at times where guardianship is weak or low risk. Hence, in is more complicated than at first sight to apply Crime Pattern Theory.

## 6. Conclusions and Future Work

This work is a first step towards understanding the crime problem in SA using the Routine Activity Theory (RAT) and Crime Pattern Theory (CPT). It has concentrated on crimes common to both SA and the regions where these theories were developed, and in doing so has raised a number of issue around their cross-cultural application, especially in Arabic countries. In particular, the dominance of MVT in SA causes complications, as MVT is not well embedded within either RAT or CPT in the West, maps poorly to standard government socio-demographic statistics used in practical applications of the theories, and, furthermore, cultural differences render the general theories difficult to apply in SA. The present study raises key questions about the appropriateness of the factors that represent the RAT elements in explaining MVT, and indicates that substantial rethinking of the salient elements of an environmental backdrop may be needed in the application of Crime Pattern Theory. In addition, Western studies on MVT reviewed so far have treated contributing factors as if they have consistent influence throughout the day. However, vehicles are not stationary objects but rather move from place to place. As a result, the characteristics of neighbourhoods vary in their influence on MVT throughout the day.

More generally, these issues influence the usefulness of RAT and CPT across the crime system. While the fundamentals of the theories are sound

and applicable, cultural differences (for example, architectural oversight; the seclusion of women; the high security of residential garages at night) considerably complicate elements that would play out in RAT and CPT, both temporally and spatially, reducing their predictive utility. For example, they considerably complicate the notion of residential guardians and available targets. These features additionally shift crime to environments less commonly in action in the West (carjacking at service stations; street crime in the busiest areas of night-time economy) with the unfortunate ancillary that standard statistical metrics utilised in Western RAT and CPT studies, which tend to be residential, fail to capture key elements of the crime system, reducing predictability for these alternative crimes as well.

The next step in this research will attempt to apply the theories discussed here to explain MVT in SA, particularly in Riyadh, considering the theoretical concerns addressed in this paper. In particular, there is a substantial need for reliable, comprehensive, empirical work to evidence the applicability of the theories in SA. For example, MVT was excluded in the original RAT analysis due to concerns about multicollinearity (Cohen and Felson, 1979). It will be interesting to determine whether a replication of this seminal work in SA will require the exclusion of MVT, or possibly of a different crime due to multicollinearity. In terms of understanding MVT specifically, the analysis of vehicle recovery locations, as well as theft locations, will undoubtedly prove interesting. For example, an analysis of the recovery locations might help to shed light on the original motivation behind the theft (e.g. (Roberts & Block, 2012; Wallace, 2003)); the results of which might

provide an interesting cross-national comparison and help to validate the underlying behavioural theories.

## References

- Aasi, G. H. (2003). Islamic legal and ethical views on organ transplantation and donation. Zygon®, 38(3), 725-734.
- Al Angari, S. A. (2002). Motor Vehicle Theft Crimes in the Kingdom of Saudi Arabia. (In Arabic). Riyadh, Saudi Arabia: Ministry of Interior, Crime Prevention Research Centre.
- Al-Bashar, K. (2001). crime prevention in the Kingdom of Saudi Arabia.(In Arabic). Saudi Arabia: The Saudi Dar
- Al-Bashari, M. A.-A. (1999). Crime Patterns in the Arab World. (In Arabic). Riyadh, Saudi Arabia: Naif Arab University For Security Sciences
- Al-Khalifah, A. H. (1997). The social constraints for crime distribution in Riyadh.(In Arabic). Riyadh: Crime Prevention Research Centre
- Al-Kharif, R. (1998). Crime in Saudi cities.(In Arabic) Riyadh, Saudi Arabia: Crime Prevention Research Centre
- Al-Otaibi, M. D. (2002). Secondary School Student's Tendencies toward Car Theft.(In Arabic). (Master), Naif Arab University for Security Sciences, Saudi Arabia.
- Al-Qahtani, D. N. (2008). The social and economic characteristics of juveniles who steal cars.(In Arabic). (Master), Naif Arab University for Security Sciences, Riyadh, Saudi Arabia.
- Al-Shaheen, A. M. (1996). The Factors Accompanying Car Stealing Committed By Juveniles.(In Arabic). (Master), Naif Arab University for Security Sciences, Riyadh, Saudi Arabia.
- Aldawsari, I. (1997). The spatial distribution of crime in Jeddah and examining social, economic and educational characteristics of criminal prisoners in Jeddah's prison.(In Arabic). Riyadh: Crime Prevention Research Centre
- AlMarzougi, H., Al-Ghamdi, A., & Alsyad, A. (1986). The relationship between social, family, educational and economical characteristics of prisoners who are non-drug offenders nd their relation to types of crime in the Kingdom of Saudi Arabia. Riyadh: Crime Prvention Research Centre.
- Almatrafi, M. (2005). Geography of theft crime in Makkah. (In Arabic). (Master ), Umm Al qura University (Unpublished), Makkah, Saudi Arabia.
- Alotaibi, N. (2016). Street view with parked cars and houses, Saudi Arabia, Riyadh. . Riyadh, Saudi Arabia: Unpublished photograph.

- Alwelaie, A. (1993). Theft crime in Riyadh City; an analytic study of geography of crime.(In Arabic). Riyadh: Centre for Crime Prevention, Minstry of interior of Saudi Arabia.
- Andresen, M. A. (2006). A spatial analysis of crime in Vancouver, British Columbia: a synthesis of social disorganization and routine activity theory. The Canadian Geographer/Le Géographe canadien, 50(4), 487-502.
- Andresen, M. A., Brantingham, P. J., & Kinney, J. B. (2010). Classics in environmental criminology: CRC Press.
- Boba, R. (2005). Crime analysis and crime mapping (3 ed.). Thousand Oaks, CA: SAGE Publications.
- Brantingham, P. J., & Brantingham, P. L. (1993). Environment, routine and situation: Toward a pattern theory of crime. Advances in criminological theory, 5, 259-294.
- Brantingham, P. J., & Brantingham, P. L. (2008). 5. Crime pattern theory. Environmental criminology and crime analysis, 78.
- Brantingham, P. L., & Brantingham, P. J. (1981). Notes on the geometry of crime. Environmental criminology, 1981, 27-54.
- Brantingham, P. L., & Brantingham, P. J. (1993b). Nodes, paths and edges: Considerations on the complexity of crime and the physical environment. Journal of Environmental Psychology, 13(1), 3-28.
- Brantingham, P. L., & Brantingham, P. J. (1995). Criminality of place. European Journal on Criminal Policy and Research, 3(3), 5-26.
- Brantingham, P. L., Wuschke, K., Frank, R., & Brantingham, P. J. (2011).

  Crime Emergence and Simulation Modeling: Modeling crime space. In C. Sullivan, L. Kennedy, & J. M. McGloin (Eds.), Crime emergence: Reducing uncertainty in theory and research: Routledge.
- Bryant, C. D. (2012). Routledge Handbook of Deviant Behavior: Taylor & Francis.
- Ceccato, V., Haining, R., & Signoretta, P. (2002). Exploring offence statistics in Stockholm City using spatial analysis tools. Annals of the Association of American Geographers, 92(1), 29-51.
- Central Department of Statistics and Information. (2007).

  Population&Housing. Retrieved from Saudi Arabia:

  <a href="http://www.stats.gov.sa/sites/default/files/cdsi">http://www.stats.gov.sa/sites/default/files/cdsi</a> data/yb45/Pages/Engli shChapter2.htm
- Central Department of Statistics and Information. (2008a). Demographic Survey of Saudi Arabia. Retrieved from Saudi Arabia

- Central Department of Statistics and Information. (2008b). Labour Force in Saudi Arabia Statistical Yearbook. Annual Report. Saudi Arabia: Central Department of Statistics and Information.
- Central Department of Statistics and Information. (2009). Labour Force in Saudi Arabia. Saudi Arabia, Riyadh: Central Department of Statistics and Information.
- Central Department of Statistics and Information. (2010). Statistical Yearbook Annual Report. Saudi Arabia, Riyadh: Central Department of Statistics and Information.
- Central Department of Statistics and Information. (2012). Statistical Yearbook 2012. Retrieved from Saudi Arabia, Riyadh:
- Clarke, R. V. (2002). Thefts of and from Cars in Parking Facilities: US Department of Justice, Office of Community Oriented Policing Services.
- Clarke, R. V., & Harris, P. M. (1992). Auto theft and its prevention. Crime and justice, 1-54.
- Clarke, R. V., & Mayhew, P. (1994). Parking patterns and car theft risks: Policy-relevant findings from the British Crime Survey. Crime prevention studies, 3, 91-107.
- Cohen, L. E., & Felson, M. (1979). Social change and crime rate trends: A routine activity approach. American Sociological Review, 588-608.
- Cohen, L. E., Felson, M., & Land, K. C. (1980). Property crime rates in the United States: A macrodynamic analysis, 1947-1977; with ex ante forecasts for the mid-1980s. American Journal of Sociology, 90-118.
- Compton, G. (2013). Population and Household Estimates for the United Kingdom, March 2011 Statistical bulletin. United Kingdom: Office for National Statistics.
- Copes, H. (1999). Routine activities and motor vehicle theft: A crime specific approach. Journal of Crime and Justice, 22(2), 125-146.
- Cornish, D. B., & Clarke, R. V. (2008). 2. The rational choice perspective. Environmental criminology and crime analysis, 21.
- Cozens, P. M., Saville, G., & Hillier, D. (2005). Crime prevention through environmental design (CPTED): a review and modern bibliography. Property management, 23(5), 328-356.
- Dauvergne, M. (2008). Motor vehicle theft in Canada, 2007. Juristat , 28(10).

- David, P. R., & Scott, J. W. (1973). A crosscultural comparison of juvenile offenders, offenses, due processes, and societies: The Cases of Toledo, Ohio, and Rosario, Argentina. Criminology, 11(2), 183-205.
- Department for Transport. (2016). Road Traffic Estimates: Great Britain 2015. Retrieved from UK:

  <a href="https://www.gov.uk/government/uploads/system/uploads/attachment\_data/file/524261/annual-road-traffic-estimates-2015.pdf">https://www.gov.uk/government/uploads/system/uploads/attachment\_data/file/524261/annual-road-traffic-estimates-2015.pdf</a>
- Drugs and Crime Prevention Committee. (2002). Inquiry into Motor Vehicle Theft, Final Report. Australia: Parliament of Victoria & Drugs and Crime Prevention Committee.
- Eck, J. E., Chainey, S., Cameron, J., & Wilson, R. (2005). Mapping crime: Understanding hotspots. Washington DC.: National Institute of Justice.
- Eck, J. E., & Weisburd, D. (1995). Crime places in crime theory. Crime and place, crime prevention studies, 4, 1-33.
- Farrell, G., Tilley, N., Tseloni, A., & Mailley, J. (2011). The crime drop and the security hypothesis. Journal of Research in Crime and Delinquency, 48(2), 147-175.
- FBI. (2016). Crime in the United States, 2015. Retrieved from Washington, D.C: <a href="https://ucr.fbi.gov/crime-in-the-u.s/2015/crime-in-the-u.s.-2015/home">https://ucr.fbi.gov/crime-in-the-u.s/2015/crime-in-the-u.s.-2015/home</a>
- Federal Bureau of Investigation. (2011). Ten-Year Arrest Trends. from U.S. Dept. of Justice, Federal Bureau of Investigation <a href="https://www.fbi.gov/about-us/cjis/ucr/crime-in-the-u.s/2011/crime-in-the-u.s-2011/tables/table-32">https://www.fbi.gov/about-us/cjis/ucr/crime-in-the-u.s/2011/crime-in-the-u.s-2011/tables/table-32</a>
- Federal Bureau of Investigation. (2012a). Offenses Cleared Uniform Crime Report, Crime in the United States, 2012. United States: U.S. Dept. of Justice, Federal Bureau of Investigation.
- Federal Bureau of Investigation. (2012b). Uniform Crime Reports-Property crime. Retrieved from <a href="https://www.fbi.gov/about-us/cjis/ucr/crime-in-the-u.s/2012/crime-in-the-u.s-2012/property-crime/property-crime">https://www.fbi.gov/about-us/cjis/ucr/crime-in-the-u.s/2012/crime-in-the-u.s-2012/property-crime/property-crime</a>
- Felson, M. (1986). Linking criminal choices, routine activities, informal control, and criminal outcomes The reasoning criminal (pp. 119-128): Springer.
- Felson, M., & Clarke, R. V. (1998). Opportunity makes the thief. Police research series, paper, 98.
- Feng, Y., & Luo, J. (2016). When Do Luxury Cars Hit the Road? Findings by A Big Data Approach eprint arXiv:1605.02827. Retrieved from <a href="https://arxiv.org/pdf/1605.02827.pdf">https://arxiv.org/pdf/1605.02827.pdf</a>
- Fleming, Z., Brantingham, P., & Brantingham, P. (1994). Exploring auto theft in British Columbia. Crime prevention studies, 3, 47-90.

- Flowers, A. S. (2006a). Fact Sheet: Motor Vehicle Theft in the District of Columbia: Institute for Public Safety & Justice University of the District of Columbia.
- Flowers, A. S. (2006b). A Spatial Temporal Analysis of Motor Vehicle Theft in the District of Columbia. University of the District of Columbia: Institute for Public Safety & Justice.
- Freedom To Marry. (2016). The Freedom to Marry Internationally. Retrieved from <a href="http://www.freedomtomarry.org/pages/the-freedom-to-marry-internationally">http://www.freedomtomarry.org/pages/the-freedom-to-marry-internationally</a>
- Hannon, L., & DeFronzo, J. (1998). Welfare and property crime. Justice Quarterly, 15(2), 273-288.
- Harlow, C. W. (1988). Motor vehicle theft: US Department of Justice, Bureau of Justice Statistics Washington, DC.
- Harrendorf, S., Heiskanen, M., & Malby, S. (2010). International statistics on crime and justice: European Institute for Crime Prevention and Control, affiliated with the United Nations (HEUNI).
- Henry, L. M., & Bryan, B. A. (2000). Visualising the spatio-temporal patterns of motor vehicle theft in Adelaide, South Australia. Paper presented at the Post Graduate Diploma Student, September 2000, GISCA National Key Centre for Social Applications of GIS Lecturer, GISCA National Key Centre for Social Applications of GIS.
- Higgins, K. (1997). Exploring motor vehicle theft in Australia (Vol. 67). Australia: Australian Institute of Criminology Canberra.
- Hipp, J. R. (2007). Block, tract, and levels of aggregation: neighborhood structure and crime and disorder as a case in point. American Sociological Review, 72(5), 659-680.
- Howden, L. M., & Meyer, J. A. (2010). Age and sex composition: 2010. 2010 Census Briefs, US Department of Commerce, Economics and Statistics Administration. US CENSUS BUREAU.
- Ḥumayd, A. A. S. (1979). Islamic criminal law: a comparative study between Islamic criminal law and positive laws. Saudi Arabia: Dār Ṭuwyaq.
- Kapland, H., O'kane, K., Lavrakas, P., & Pesce, E. (1978). Crime prevention through environmental design: final report on commercial demonstration, Portland, Oregon may 1978. United States of America: National Institute of Justice.
- Kennedy, L. W., & Forde, D. R. (1990). Routine activities and crime: An analysis of victimization in Canada. Criminology, 28, 137.
- Lockwood, B. (2012). The presence and nature of a near-repeat pattern of motor vehicle theft. Security Journal, 25(1), 38-56.

- Lofquist, D., Lugaila, T., O'Connell, M., & Feliz, S. (2012). Households and families: 2010. Retrieved from US: https://www.census.gov/prod/cen2010/briefs/c2010br-14.pdf
- Lu, Y. (2006). Spatial choice of auto thefts in an urban environment. Security Journal, 19(3), 143-166.
- Mahya, N. (2003). The relationship between crime rates and growth and density of population of Riyadh at police district levels. (In Arabic). (Master), Naif Arab University for Security Sciences (Unpublished), Riyadh.
- McCaghy, C. H., Giordano, P. C., & Henson, T. K. (1977). Auto Theft-Offender and Offense Characteristics. Criminology, 15, 367.
- McCormick, A. V., Plecas, D. B., & Cohen, I. M. (2007). Motor Vehicle Theft: An Analysis of Recovered Vehicles in the Fraser Valley: University College of the Fraser Valley, Centre for Public Safety and Criminal Justice Research.
- Messner, S. F., & Blau, J. R. (1987). Routine leisure activities and rates of crime: A macro-level analysis. Social Forces, 65(4), 1035-1052.
- Miethe, T. D., Stafford, M. C., & Long, J. S. (1987). Social differentiation in criminal victimization: A test of routine activities/lifestyle theories. American Sociological Review, 184-194.
- Ministry of Interior. (2015). Crime Statistics in Saudi Arabia for 1435H (In Arabic). Retrieved from <a href="https://www.moi.gov.sa/wps/portal/Home/sectors/moidiwan/contents/!ut/p/z0/fY49C8IwFEX\_SpeM5b3E2LoWh\_oFog7WLOHRBok2iW2D-PNtdnG4wzlcLhcUNKA8ve2dog2e-plvqtC4lXLDpdivFmuJVXE-lcdDzbEUcKERdqD-l-YV-xgGVYFqg4\_mE6Fpg3PkuywlyTH0DH\_IjEaGU6TojI8TQxesTmgSay5yjrlAviQ9P3k96-sXGFz4CQ!!/</a>
- Ministry of Interior. (2016). Crime Statistics in Saudi Arabia for 1436H (In Arabic). Retrieved from https://www.moi.gov.sa/wps/portal/Home/sectors/moidiwan/contents/!ut/p/z0/fY49C8IwFEX\_SpeM5b3GtHUtDvULRB2sWcKjBok2iU2D-PNtdnG4wzlcLhckdCAdvc2dovG0hpmvslK4EWJdCL5bLlYCm-p0rA\_7tsCaw5kCbEH-L80r5jG0sgHZexf1J0LXe2vJ3bKUJIMfGP6QGQWGU6RotYsTQ-uNSqgTK17mW0Yci4rU\_0T1bC9fzERYPQ!!/p0/IZ7\_11D8H2G0L024E0A\_M02THI10080=CZ6\_0I44H142K83C40A6RQ70LG1072=MECTX!QCPmoi\_QCAdiwanQCPmoiQCAhomeQCAcontentQCAarQCPhomeQCPnewsQCPne\_wsQCAarchiveQCPmoi\_news\_15-06-2016b\_ar==/
- Ministry of the Interior. (2014). Statistical yearbook of the Ministry of Interior. Riyadh, Saudi Arabia.

- Mirrlees-Black, C., Mayhew, P., & Percy, A. (1996). The 1996 British Crime Survey England and Wales. London: Home Office Statistical Bulletin.
- Office for National Statistics. (2009). Office for National Statistics National Population Projections 2008-based. United Kingdom: Office for National Statistics..
- Office for National Statistics. (2012). Crime in England and Wales, Quarterly First Release to December 2011. United Kingdom: Office for National Statistics.
- Office for National Statistics. (2013). Full report Women in the labour market. Retrieved from United Kingdom:

  <a href="https://www.ons.gov.uk/employmentandlabourmarket/peopleinwork/employmentandemployeetypes/articles/womeninthelabourmarket/2013-09-25">https://www.ons.gov.uk/employmentandlabourmarket/peopleinwork/employmentandemployeetypes/articles/womeninthelabourmarket/2013-09-25</a>
- Office for National Statistics. (2014). Large increase in 20 to 34-year-olds living with parents since 1996. Retrieved from <a href="http://www.ons.gov.uk/ons/rel/family-demography/young-adults-living-with-parents/2013/sty-young-adults.html">http://www.ons.gov.uk/ons/rel/family-demography/young-adults-living-with-parents/2013/sty-young-adults.html</a>
- Office for National Statistics. (2015). Annual Mid-year Population Estimates, 2014. Retrieved from United Kingdom:

  <a href="https://www.ons.gov.uk/peoplepopulationandcommunity/populationandmigration/populationestimates/bulletins/annualmidyearpopulationestimates/2015-06-25">https://www.ons.gov.uk/peoplepopulationandcommunity/populationandcommunity/populationandcommunity/populationestimates/bulletins/annualmidyearpopulationestimates/2015-06-25</a>
- Paynich, R., & Hill, B. (2011). Fundamentals of Crime Mapping: Principles and Practice: Jones & Bartlett Learning.
- Piza, E., Feng, S., Kennedy, L., & Caplan, J. (2016). Place-based correlates of Motor Vehicle Theft and Recovery: Measuring spatial influence across neighbourhood context. Urban Studies, 0042098016664299.
- Police Department in Riyadh. (2014). Crime Statistics in Riyadh. Riyadh, Saudi Arabia: Ministry of Interior, Public Security, Police Department in Riyadh.
- Qari, A. A., Balobaid, A. S., Rawashdeh, R. R., & Al-Sayed, M. D. (2013). The development of genetic counseling services and training program in Saudi Arabia. Journal of genetic counseling, 22(6), 835-838.
- Reher, D. S. (1998). Family ties in Western Europe: persistent contrasts. Population and development review, 203-234.
- Rengert, G. F. (1997). Auto theft in central Philadelphia. Policing for prevention: Reducing crime, public Intoxication and injury, Crime Prevention Studies, 7, 199-219.

- Rice, K. J., & Smith, W. R. (2002). Socioecological models of automotive theft: Integrating routine activity and social disorganization approaches. Journal of Research in Crime and Delinquency, 39(3), 304-336.
- Roberts, A., & Block, S. (2012). Explaining temporary and permanent motor vehicle theft rates in the United States: a crime-specific approach. Journal of Research in Crime and Delinquency, 0022427812453143.
- Sa'ud, I. U. o. I. M. I. (1984). The application of Islamic punishments and its effects on society: selections of papers presented to the Conference on Islamic Jurisprudence organized by the Islamic University of Imam Muhammad Ibn Sa'ud, Riyadh 1396 H: Imam University Press.
- Sadik-Khan, J. (2012). New York City bridge traffic volumes 2010. New York, NY: New York City Department of Transportation.
- Sallybanks, J., & Brown, R. (1999). Vehicle crime reduction: turning the corner: Home Office, Policing and Reducing Crime Unit, Research, Development and Statistics Directorate.
- Saville, G., & Murdie, R. (1988). The spatial analysis of motor vehicle theft: A case study of Peel Region, Ontario. Journal of Police Science and Administration, 16(2), 126-135.
- Silver, W. (2007). Crime statistics in Canada, 2006: Canadian Centre for Justice Statistics.
- Suresh, G., & Tewksbury, R. (2013). Locations of motor vehicle theft and recovery. American Journal of Criminal Justice, 38(2), 200-215.
- The World Bank. (2016). Labor force, female, 2011. Retrieved from <a href="http://data.worldbank.org/indicator/SL.TLF.TOTL.FE.ZS">http://data.worldbank.org/indicator/SL.TLF.TOTL.FE.ZS</a>
- Tremblay, P., Clermont, Y., & Cusson, M. (1994). JOCKEYS AND JOYRIDERS Changing Patterns in Car Theft Opportunity Structures. British Journal of Criminology, 34(3), 307-321.
- U.S. Department of Justice. (2000). Analysis of motor vehicle theft using survival model. Crime in the United States 2000. Retrieved from <a href="https://ucr.fbi.gov/crime-in-the-u.s/2000/00sec5.pdf">https://ucr.fbi.gov/crime-in-the-u.s/2000/00sec5.pdf</a>
- U.S.Bureau of Labor Statistics. (2013). Women in the Labor Force: A Databook. Retrieved from United States: <a href="https://www.bls.gov/cps/wlf-databook-2012.pdf">https://www.bls.gov/cps/wlf-databook-2012.pdf</a>
- United States Census Bureau. (2015). Population and Housing Unit Estimates. Retrieved from <a href="http://www.census.gov/popest/data/national/totals/2014/index.html">http://www.census.gov/popest/data/national/totals/2014/index.html</a>
- Van Dijk, J., Tseloni, A., & Farrell, G. (2012). The international crime drop: new directions in research: Springer.

- Wallace, M. (2003). Motor vehicle theft in Canada, 2001. Canada: Canadian Centre for Justice Statistics.
- Walsh, J. A., & Taylor, R. B. (2007a). Community structural predictors of spatially aggregated motor vehicle theft rates: Do they replicate? Journal of Criminal Justice, 35(3), 297-311.
- Walsh, J. A., & Taylor, R. B. (2007b). Predicting decade-long changes in community motor vehicle theft rates impacts of structure and surround. Journal of Research in Crime and Delinquency, 44(1), 64-90.
- Webb, B. (1994). Steering column locks and motor vehicle theft: Evaluations from three countries. Crime prevention studies, 2, 71-89.
- Weisburd, D., Groff, E., & Yang, S.-M. (2011). Understanding developmental crime trajectories at places: social disorganization and opportunity perspectives at micro units of geography. National Institute of Justice, Washington, DC.
- Weisel, D. L., Smith, W. R., Garson, G. D., Pavlichev, A., & Wartell, J. (2006). Motor vehicle theft: Crime and spatial analysis in a non-urban region. Rockville, MD: National Institute of Justice.
- White, E. (2012). 2011 Census: Key Statistics for England and Wales, March 2011 Statistical bulletin. United Kingdom: Office for National Statistics.
- Yar, M. (2005). The novelty of 'cybercrime'an assessment in light of routine activity theory. European Journal of Criminology, 2(4), 407-427.

Figure 1. The process of how RAT was derived.

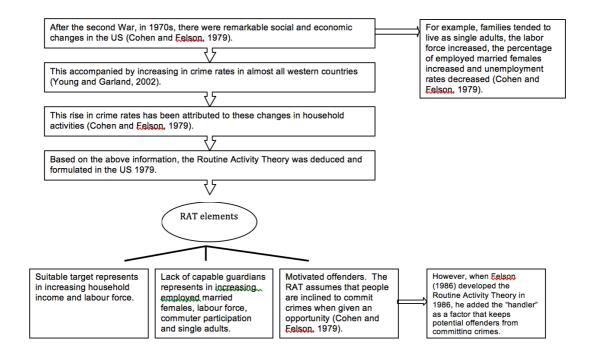


Table 1. Main elements of CPT

| Factor              | Explanation   | Example   |
|---------------------|---|---|
| Activity<br>nodes   | When patterns of victims overlap spatially and temporally with the patterns of offenders, crime occurs. These overlaps are most likely to occur close to high-activity nodes that are regularly visited by victims and offenders (P. J. Brantingham & Brantingham, 2008). | High concentrations of crime events are likely to occur close to activity nodes such as subway stations or bus stops and bars (P. J. Brantingham & Brantingham, 2008; P. L. Brantingham & Brantingham, 1993b) |
| Awareness<br>spaces | Criminals are more likely to commit crimes in areas that are well known to them or they are aware of (1993, 2008; 1993b).   | Places such as work, school and shopping centres are key to building awareness spaces as they determine the routes that people will regularly use.  |
| Crime<br>generators | Areas or places that many people tend to be in or near, due to their activities (P. J. Brantingham & Brantingham, 2008; 1995).  | in might generate car thefts (P. L. Brantingham & Brantingham, 1995).   |
| Crime<br>attractors | Areas or nodes that attract potential offenders specifically to commit (P. J. Brantingham & Brantingham, 2008; 1995)  | An abandoned building might attract drug dealers to establish a market inside it.   |

Table 2. An overview of the factors that influence MVT and how these link up to Routine Activity Theory.

| F                   | Effect of different factors on MVT  |  |  |  |  |  |  |
|---------------------|---|--|--|--|--|--|--|
| Factor              | Positive  | Negative   | No effect  |  |  |  |  |
| Young<br>population | - The highest proportion of arrested for vehicle theft in US (Clarke and Harris, 1992) and (Federal Bureau of Investigation, 2011) - A positive relationship with temporary MVT in Roberts and Block (2012) Areas with high percentage of them tend to experience high MVT rates in Canada (Andresen, 2006) At greater risk of being victims of MVT in England and Wales (Sallybanks & Brown, 1999) | - Places with a high percentage of them tend to experience low MVT rates in a southern U.S. parish (Copes, 1999).                        | - No relationship with permanent MVT Roberts and Block (2012) in the US - No any significant effect on MVT in large metropolitan counties in the U.S. Hannon and DeFronzo (1998) |  |  |  |  |
| Poverty             | A positive correlation with<br>MVT in the US (Copes,<br>1999; Flowers, 2006a;<br>Hannon & DeFronzo, 1998;<br>Messner & Blau, 1987)  | ====   | ====   |  |  |  |  |
| Unemployment        | A positive relationship with MVT rates in the US (Hannon & DeFronzo, 1998; Roberts & Block, 2012) and in UK (Sallybanks & Brown, 1999).   | ====   | ====   |  |  |  |  |
| Ethnicity           | - Areas with high racial heterogeneity in the U.S. tend to experience high MVT rates (Walsh & Taylor, 2007b) Areas characterised as multi-ethnic tend to have high MVT rates in England and Wales (Sallybanks & Brown, 1999)  | - Andresen (2006) found that levels of ethnic heterogeneity have significant negative relationships with MVT rates in Vancouver, Canada. | - Rice and Csmith (2002) did find a significant influence of racial heterongenity on MVT rates in the Southeastern U.S.  |  |  |  |  |
| Road density        | A positive relationship with<br>the rates of MVT in the<br>U.S. (Copes, 1999)   | ====   | ====   |  |  |  |  |
| Female<br>employed  | A positive effect on MVT in<br>the US (Hannon &<br>DeFronzo, 1998)  | ====   | ====   |  |  |  |  |

| Population               | - Population density has a positive relationship with MVT in the U.S. (Copes, 1999)   | Areas with higher population have lower MVT rates in the US (Rice & Smith, 2002).   | Population density<br>has no significant<br>influence on MVT<br>rates in Canada<br>(Andresen, 2006;<br>Kennedy & Forde,<br>1990). |
|--------------------------|---|---|---|
| Vehicle<br>density       | ====  | A negative with permanent MVT rates in the US (Roberts & Block, 2012) and MVT rates in US (Clarke & Harris, 1992)   | No a significant correlation with MVT in US (Copes, 1999) and with temporary MVT in US (Roberts & Block, 2012).                   |
| Single parent families   | - At greater risk of being victims of MVT in England and Wales(Sallybanks & Brown, 1999), in the US (Flowers, 2006a).   | ====  | No significant<br>influence on MVT<br>rates in Canada<br>(Andresen, 2006)   |
| Household<br>incomes     | - A positive association<br>with MVT rates in US<br>(Hannon & DeFronzo,<br>1998)  | - A negative association with MVT rates in England and Wales(Sallybanks & Brown, 1999) in US (Harlow, 1988; Roberts & Block, 2012; Walsh & Taylor, 2007a) and in Canada (Kennedy & Forde, 1990) | ====  |
| Rental<br>houses/renters | MVTs were higher in places where there are higher percentages of people living in rental houses in England and Wales(Clarke & Mayhew, 1994; Sallybanks & Brown, 1999) and in US (Flowers, 2006a; Harlow, 1988; Weisel et al., 2006)                   | ====  | ====  |
| Time                     | Night hours accounted for<br>the highest number of<br>MVTs in US (Clarke, 2002;<br>Flowers, 2006b; Weisel et<br>al., 2006), in UK (Mirrlees-<br>Black et al., 1996),<br>(Fleming et al., 1994) in<br>Canada and in Australia<br>(Henry & Bryan, 2000) | ====  | ====  |

Table 3. MVT studies that indicate the effects of environmental variables

|                           | Factor  |  |  |  |  |  |
|---------------------------|---|--|--|--|--|--|
| Generators MVT attractors |   | Studies  |  |  |  |  |
| Residential<br>Areas      | Near home of cars owner   | Research on MVT has shown that the majority of cars are stolen from driveways near the owner's house in Canada (Fleming et al., 1994; McCormick et al., 2007), in Sweden (Ceccato et al., 2002), in US (U.S. Department of Justice, 2000; Weisel et al., 2006), in UK (Clarke & Mayhew, 1994). |  |  |  |  |
|                           | Type of houses such as terraces and flats                         | A higher likelihood for people who live in certain types of houses to be victims of car theft, such as terraced houses in England and Wales (Clarke & Mayhew, 1994), flats in Sweden (Ceccato et al., 2002) and in England and Wales (Clarke & Mayhew, 1994)                                   |  |  |  |  |
|                           |   | - Have higher frequencies of MVT incidents than other  |  |  |  |  |
| Roads                     | Major roads   | parts as a result of the presence of specific characteristics; for instance, it is easier to enter and   |  |  |  |  |
|                           |   | access from different locations in US (Lu, 2006; Suresh &  |  |  |  |  |
|                           |   | Tewksbury, 2013) and in Australia (Henry & Bryan, 2000).   |  |  |  |  |
|                           | Other roads   | Those roads that may have certain activities taking place along them tend to attract car thieves (Lu, 2006).   |  |  |  |  |
|                           | Car dealership  | - More vulnerable to having high concentrations of MVT in US (Roberts & Block, 2012; Weisel et al., 2006) in Canada (Fleming et al., 1994; Saville & Murdie, 1988).  |  |  |  |  |
|                           | Auto repair shops   | - Attract potential offenders to steal vehicles in US (Roberts & Block, 2012; Weisel et al., 2006).  |  |  |  |  |
| Business<br>Areas         | Car Parks   | - Have high frequency of MVT incidents in US (U.S. Department of Justice, 2000)(Rengert, 1997), in Australia(Drugs and Crime Prevention Committee, 2002; Higgins, 1997). In England and Wales (Sallybanks & Brown, 1999) and in Canada (Fleming et al., 1994; Wallace, 2003).                  |  |  |  |  |
|                           | Bars, nightclubs,<br>theatres,<br>restaurants and<br>high schools | - These types of facilities have been found to be more vulnerable to have high concentrations of MVT in US (Lu, 2006; Rengert, 1997; Weisel et al., 2006)  |  |  |  |  |

Table 4. Saudi studies on the geography of crime.

| Study                       | Aim  | Scale                   | Data   | Methodology  | Key findings   |
|-----------------------------|--|-------------------------|--|--|--|
| AlMarzougi et al.<br>(1986) | To determine the relationship between the social, family, educational and economical characteristics of prisoners and their relation to types of crime in SA.    | Macro level             | Interviewing criminals in prisons in SA  | Simple statistical tests   | A large number of prisoners were young, unmarried, low qualified, unemployed and had lived in instability with families on low incomes.  |
| Alwelaie (1993)             | Investigating the variations in<br>spatial distributions of different<br>types of theft crime across<br>Riyadh's districts.                                      | Micro level<br>research | Crime statistics / interviewees with prisoners   | Regression analysis and thematic maps  | Most theft in Riyadh occurred in daytime, day of the week or monthly trends showed no variations. The Characteristics of the prisoners based on the sample 34% were workers, 20% were unemployed, 97.2% were male and 50.4% aged between 25 and 39.  |
| Al-Khalifah<br>(1997)       | Examining the relationship<br>between crime rates among<br>Riyadh's neighbourhoods and<br>socio-economic demographic<br>variables for neighbourhoods             | Micro level<br>research | Crime statistics/ socio-<br>economic demographic<br>variables for Riyadh's<br>neighbourhoods | Traditional statistical<br>methods, such as<br>Pearson's correlation<br>and multiple<br>regression | Crime rates in Riyadh were positively correlated with unemployment rate, poverty level, unstable family and a proportion of young males. In contrast, crime rates negatively correlated with factors including high levels of qualification and higher income families (Al-Khalifah, 1997)   |
| Aldawsari (1997)            | Exploring the spatial distribution of crime in Jeddah and identifying social, economic and educational characteristics of criminal prisoners in Jeddah's prison. | Meso- analytic<br>level | Crime data at police districts in Jeddah, on interviews with a sample of prisoners.          | Regression analysis<br>and creating thematic<br>maps to display crime<br>rates.                    | Theft crimes were the highest among other types of crime, making up 48.7% of total crimes. The highest proportion of prisoners were non-Saudis. The criminals who were aged from 25-30 years presented the highest percentage of criminals (31.4%). Additionally, the high proportion of criminals interviewed were males, unmarried, unqualified, unemployed. |
| Al-Kharif (1998)            | Exploring occurrences of different types of crime in 58 Saudi cities for the period 1407H (1986) to 1413H (1992).  | Macro-analytic<br>level | Crime statistics, population data and interviewees with prisoners                            | Traditional statistics such as stepwise regression analysis.                                       | Saudi cities with high population density and a high percentage of non-Saudis tended to have higher MVT rates. The proportion of Saudi arrestees was lower than non-Saudi arrestees within the studied cities. About 60% of those arrested were aged between 19 and 36 and the highest proportion unmarried and unemployed.                                    |
| Mahya (2003)                | Investigating the relationship<br>between population density and<br>crime rates at police district levels  | Meso-analytic<br>level  | Crime statistics and population data   | Using Pearson's correlation to measure this relationship.  | The relationship between population density and crime rates was positive while there was a negative relationship with distance from the centre of the city.  |
| Almatrafi (2005)            | Identifying the spatial distribution of theft crime in Makkah and the characteristics of a sample of prisoners in Makkah   | Micro level<br>research | Crime statistics and interviewees with prisoners   | traditional statistical<br>methods, for instance<br>a chi-squared test                             | Arrested offenders reported committing crimes between 6 pm and 12 am. The majority of prisoners were characterized by low educational levels, were unemployed and unmarried.   |

Table 5. SA studies that focus on MVT

| Study                | Aim   | Scale                      | Data   | Methodology                 | Key findings   |
|----------------------|---|----------------------------|--|-----------------------------|--|
| Al Angari<br>(2002)  | Identifying the characteristics of car thieves in SA                              | Macro<br>level             | Crime statistics / interviewees with prisoners   | Simple statistical tests    | The majority of them had low educational levels, lived in poverty and were unmarried   |
| Al-Qahtani<br>(2008) | Identifying the<br>characteristics of<br>teenagers who<br>had committed<br>MVT    | Meso-<br>analytic<br>level | Interviewees with<br>teenagers who had<br>committed MVT and<br>been imprisoned in<br>the Riyadh Social<br>Care Centre.   | Simple<br>statistical tests | 68% of the sample stole vehicles for joyriding, and about 76% of the sample indicated that victims left their vehicles unprotected.            |
| Al-Shaheen<br>(1996) | Investigating the factors that motivate Riyadh and Jeddah teenagers to commit MVT | Macro<br>level             | Interviewees with juveniles who had committed car theft and were imprisoned in the Riyadh and Jeddah Social Care centres | Simple<br>statistical tests | Most of the sample reported living in unstable families and targeting unprotected cars   |
| Al-Otaibi<br>(2002)  | Examining the views of Riyadh secondary-school students towards car theft         | Macro<br>level             | Interviewees with secondary school students  | Simple<br>statistical tests | Most of the students interviewed thought people might commit car theft in order to bring more attention to themselves or to seem more likeable |

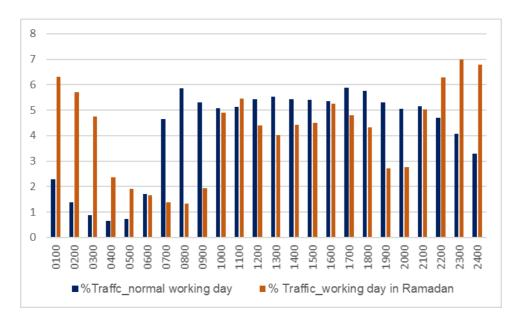


Figure (2) a bar chart showing the percentage of vehicle traffic for the working day on a normal day and during Ramadan in Riyadh. Source: High Commission for Development of Riyadh (2012).

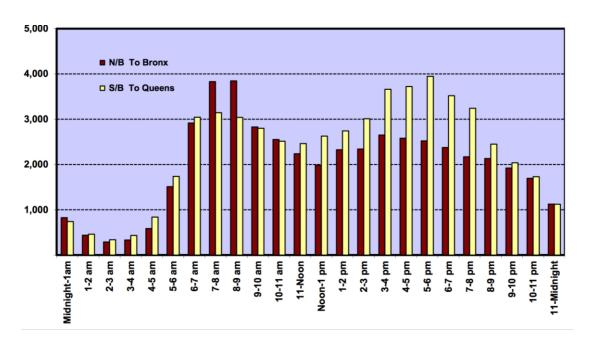


Figure (3) Hourly traffic volumes on Bronx-Whitestone Bridge, New York in the US in 2010. Source:(Sadik-Khan, 2012).

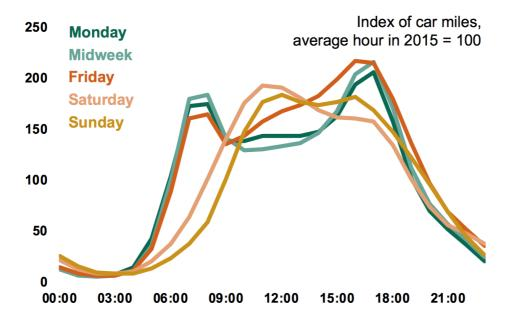


Figure (4) Daily car traffic trends on all roads in the UK. Source: (Department for Transport, 2016).



Figure (5) Street view shows houses and parked cars, Riyadh, SA. Source:(Alotaibi, 2016).

<sup>&</sup>lt;sup>i</sup> The Hijri calendar is a lunar calendar, beginning 622 CE, and denoted either with "AH" before the date or "H" after the date. As it is a lunar calendar, it does not map exactly to common era years, but for convenience we have given either the exact CE year where an exact date is specified, or an indication of the CE year the majority of the AH year falls within where a year is discussed. All the original analysis was conducted in AH years.