This article was downloaded by: [University of Leeds] On: 10 December 2014, At: 01:33 Publisher: Taylor & Francis Informa Ltd Registered in England and Wales Registered Number: 1072954 Registered office: Mortimer House, 37-41 Mortimer Street, London W1T 3JH, UK



## Journal of Maps

Publication details, including instructions for authors and subscription information: <u>http://www.tandfonline.com/loi/tjom20</u>

## Geology of the Dhaulagiri-Annapurna-Manaslu Himalaya, Western Region, Nepal. 1:200,000

Andrew J. Parsons<sup>a</sup>, Richard D. Law<sup>b</sup>, Michael P. Searle<sup>c</sup>, Richard J. Phillips<sup>a</sup> & Geoffrey E. Lloyd<sup>a</sup>

<sup>a</sup> School of Earth & Environment, University of Leeds, Leeds, UK

<sup>b</sup> Department of Geosciences, Virginia Tech, Blacksburg, USA

<sup>c</sup> Department of Earth Sciences, University of Oxford, Oxford, UK Published online: 09 Dec 2014.

To cite this article: Andrew J. Parsons, Richard D. Law, Michael P. Searle, Richard J. Phillips & Geoffrey E. Lloyd (2014): Geology of the Dhaulagiri-Annapurna-Manaslu Himalaya, Western Region, Nepal. 1:200,000, Journal of Maps

To link to this article: <u>http://dx.doi.org/10.1080/17445647.2014.984784</u>

### PLEASE SCROLL DOWN FOR ARTICLE

Taylor & Francis makes every effort to ensure the accuracy of all the information (the "Content") contained in the publications on our platform. Taylor & Francis, our agents, and our licensors make no representations or warranties whatsoever as to the accuracy, completeness, or suitability for any purpose of the Content. Versions of published Taylor & Francis and Routledge Open articles and Taylor & Francis and Routledge Open Select articles posted to institutional or subject repositories or any other third-party website are without warranty from Taylor & Francis of any kind, either expressed or implied, including, but not limited to, warranties of merchantability, fitness for a particular purpose, or non-infringement. Any opinions and views expressed in this article are the opinions and views of the authors, and are not the views of or endorsed by Taylor & Francis. The accuracy of the Content should not be relied upon and should be independently verified with primary sources of information. Taylor & Francis shall not be liable for any losses, actions, claims, proceedings, demands, costs, expenses, damages, and other liabilities whatsoever or howsoever caused arising directly or indirectly in connection with, in relation to or arising out of the use of the Content.

This article may be used for research, teaching, and private study purposes. Terms & Conditions of access and use can be found at <u>http://www.tandfonline.com/page/terms-and-conditions</u>

It is essential that you check the license status of any given Open and Open Select article to confirm conditions of access and use.

#### SCIENCE

# Geology of the Dhaulagiri-Annapurna-Manaslu Himalaya, Western Region, Nepal. 1:200,000

Andrew J. Parsons<sup>a\*</sup> <sup>(b)</sup>, Richard D. Law<sup>b</sup> <sup>(b)</sup>, Michael P. Searle<sup>c</sup>, Richard J. Phillips<sup>a</sup> and Geoffrey E. Lloyd<sup>a</sup>

<sup>a</sup>School of Earth & Environment, University of Leeds, Leeds, UK; <sup>b</sup>Department of Geosciences, Virginia Tech, Blacksburg, USA; <sup>c</sup>Department of Earth Sciences, University of Oxford, Oxford, UK

(Received 26 May 2014; resubmitted 9 October 2014; accepted 3 November 2014)

Geological mapping of mountains belts is fundamental to understanding their structure and evolution. Here, a 1:200,000 scale geological map of the central Himalaya of Western Region, Nepal is presented. This map represents a compilation of previously published maps, integrated with new geological field data. The wide spatial coverage of the map and the accompanying cross sections reveal the detailed structure of the Dhaulagiri-Annapurna-Manaslu Himalaya. The addition of modern topographic and infrastructure data makes this map suitable for navigation through the region.

Keywords: geology; Annapurna; Dhaulagiri; Manaslu; Nepal; cross sections

#### 1. Introduction

Geological mapping of mountain belts forms a vital part of the research needed to understand the geological structure and evolution of continental collision zones. We present an updated 1:200,000 scale geological map of the Dhaulagiri-Annapurna-Manaslu Himalaya, Western Region, Nepal (see Figure 1 for map location) with accompanying cross sections, based on previously published geological maps and new geological field mapping (see Main Map). The first comprehensive geological map to cover much of this region was produced by Colchen, Le Fort, and Pêcher (1981). With the use of cartographic software, our new map geospatially intergrates new geological field mapping data with previously published geological maps and satellite imagery produced since and before the work of Colchen et al. (1981) (e.g. Bollinger et al., 2004; Bordet et al., 1971; Catlos et al., 2001; Coleman, 1996; Coleman & Hodges, 1998; Colchen, Le Fort, & Pêcher, 1986; Corrie & Kohn, 2011; Gleeson & Godin, 2006; Godin, 2003; Godin, Gleeson, Searle, Ullrich, & Parrish, 2006a; Hodges, Parrish, & Searle, 1996; Larson, Godin, Davis, & Davis, 2010; Larson & Godin, 2009; Le Fort, 1975; Martin, Ganguly, & Decelles, 2010; Paudel & Arita, 2000; Paudel & Arita, 2006b; Searle, 2010; Searle & Godin, 2003; Stöcklin, 1980; Vannay & Hodges, 1996). By combining this work with modern topographic and infrastructure data, we have produced

This is an Open Access article distributed under the terms of the Creative Commons Attribution License (http://creativecommons.org/licenses/by/3.0), which permits unrestricted use, distribution, and reproduction in any medium, provided the original work is properly cited. The moral rights of the named author(s) have been asserted.



<sup>\*</sup>Corresponding author. Email: eeap@leeds.ac.uk

<sup>© 2014</sup> The Author(s). Published by Taylor & Francis.

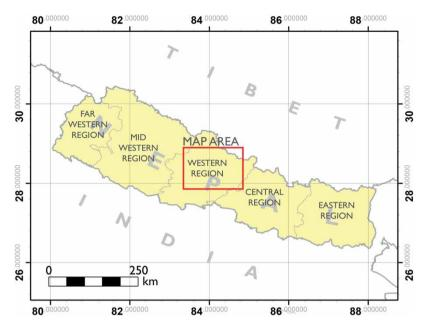


Figure 1. Regional map of Nepal. Map shows the international administrative boundaries of Nepal, India and Tibet, plus the boundaries of the five administrative districts of Nepal (data provided by ESRI Inc.). The red square indicates the location of the 1:200,000 geological map of the Dhaulagiri-Annapurna-Manaslu Himalaya.

a map plotted at a high level of geospatial precision and accuracy that should aid and encourage future geological research in the region.

#### 2. Map and cross section construction

The geological map was composed from geological field mapping data, and interpretations of ASTER and Landsat satellite imagery (United States Geological Survey) and digital elevation models (DEMs) (De Ferranti, 2012; Jarvis, Reuter, Nelson, & Guevara, 2008), integrated with previously published geological maps from the region (Figure 2) (Bollinger et al., 2004; Catlos et al., 2001; Colchen et al., 1981; Coleman, 1996; Coleman & Hodges, 1998; Gleeson & Godin, 2006; Godin, 2003; Godin, Gleeson, et al., 2006; Paudel & Arita, 2000; Paudel & Arita, 2006a, 2006b; Larson & Godin, 2009; Larson et al., 2010; Martin et al., 2010; Searle, 2010; Vannay & Hodges, 1996). Topographic contours were produced from Shuttle Radar Topography Mission (SRTM) DEMs with a 90 m resolution, originally supplied by NASA and modified by De Ferranti (2012) and Jarvis et al. (2008) who removed most no-data voids. Infrastructure data such as roads, paths, rivers, conurbations and administrative boundaries were redrafted from open source base maps and Landsat images supplied by Esri Inc. World Geodetic System 1984 (WGS 1984) was used as the reference system and geodetic datum for map projection (National Imagery & Mapping Agency, 2000). Structural data collected during field mapping were positioned on the map using global positioning system (GPS) receiver waypoints recorded in the field. The initial positions of geological boundaries were based on digital scans of published geological maps, geospatially referenced using second- and third-order polynomial transformations and mosaicked into a single map. Three classes of boundary are used to reflect the accuracy and precision of geological boundary definition. In regions 1 and 2 (Figure 2), geological

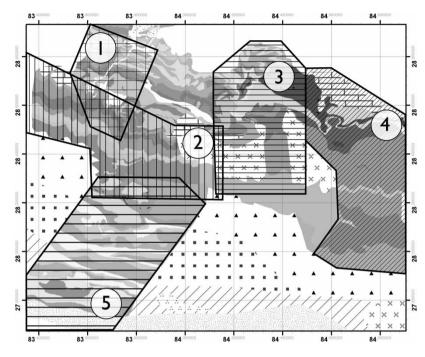


Figure 2. Sources of geological data. Greyscale version of the 1:200,000 geological map overlaid with hatched polygons to define the regions where field mapping data and previously published geological maps have been used to construct the final map. Fieldwork was conducted in regions 1 and 2 during 2012 and 2013. Geological maps used are as follows: Region 1 – Godin (2003); Region 2 – Larson and Godin (2009), Martin et al. (2010), Searle (2010); Region 3 – Coleman (1996), Catlos et al. (2001), Gleeson and Godin (2006), Godin, Gleeson, et al. (2006); Region 4 – Larson et al. (2010); Region 5 – Paudel and Arita (2000, 2006a, 2006b); Rest of map – Colchen et al. (1981), Paudel and Arita (2000), Bollinger et al. (2004).

boundaries relocated and re-orientated in accordance with data collected during recent field mapping are classified as 'observed' boundaries and carry the highest accuracy. Where possible, geological boundaries were extrapolated from known locations across the map with a high level of precision using the structure contour boundary projection method (e.g. Bennison, Olver, & Moseley, 2013), aided by interpretation of satellite imagery and local topography. These are classified as 'constrained' boundaries. In regions where no field mapping has been conducted by the authors, the geological boundaries from previously published maps are redrafted, with appropriate modifications based on interpretation of satellite imagery and local topography. Depending on the degree of accuracy at which these were defined on the previously published maps, these boundaries are classified as either 'constrained' (higher accuracy) or 'inferred' (lower accuracy) boundaries. Previously published structural data were also transferred directly from pre-existing maps to the new map sheet in the same manner. Where possible, previously published foliation readings were assigned to a particular generation of foliation (i.e. S1, S2, S3, etc.) that correlates with the new structural data collected by the authors. Where information is not available to make such correlations, the previously published foliation data is assigned the class of 'unknown foliation'.

Cross sections are redrafted from previous publications. Cross section A-A' is based on three sections produced by Paudel and Arita (2000, 2006a, 2006b). Cross sections B-B' and C-C' are based on sections produced by Searle (2010). Redrafted cross sections are modified to match the

colour scheme and stratigraphy displayed on the map. The structure displayed in these cross sections has not been modified from the original versions and may display minor discrepancies with respect to the location and orientation of newly mapped boundaries and structural data on the map. As such these cross sections should be treated as approximations of the cross sectional structure displayed on the new map. For balanced and restorable cross sections through the Kali Gandaki Valley and an alternative interpretation of some of the structures in the Tethyan Himalayan Sequence, the reader is referred to Godin (2003).

#### 3. Geography

The central Himalaya in north Western Region, Nepal is dominated by the peaks of Dhaulagiri (8167 m), Annapurna I (8091 m) and Manaslu (8156 m) which form part of a high mountain massif. Rivers flow between these peaks along steep-sided valleys that run approximately NE-SW. The most significant of these rivers are the Kali Gandaki, Marsyandi, Modi Khola and Bhudi Gandaki. The Kali Gandaki Valley is one of the largest valleys in the Himalaya and one of only a few southwards-draining river systems that originate north of the Himalayan range. Roads and trekking routes along these valleys allow for access to much of this elevated region and are indicated on the geological map.

South Western Region is characterised by low elevation (<2000 m) foothills, separated by both NE-SW and NW-SE trending valleys. To the very south of Western Region, the edge of the Himalayan foothills bounds the flat plains of the Himalayan foreland with an elevation of <200 m. Access through these foothills is gained via numerous roads and highways, also indicated on the map.

#### 4. Geology

The Himalayan orogen initiated at *ca.* 50 Ma (Najman et al., 2010) due to collision between the Indian and Asian continents. The Himalaya belt has been under a continuous state of convergence since that time, resulting in uplift and erosion of the world's largest mountain peaks (Searle, Elliott, Phillips, & Chung, 2011). The Himalaya can be divided into four tectonic units, separated by orogen parallel faults and shear zones (Figure 3). From SW to NE these units are the Sub-Himalayan Zone (SHZ), the Lesser Himalayan Sequence (LHS), the Greater Himalayan Sequence (GHS) and the Tethyan Himalayan Sequence (THS) (Le Fort, 1975). The stratigraphy and structures that define these units are displayed on the map sheet and are briefly described below. The stratigraphic framework is based on previously published work unless otherwise stated. Planar deformation fabrics plotted on the map are grouped into five distinct deformation fabrics (S1–S5) as defined by Godin (2003). Whilst Godin (2003) used these classifications to describe structures in the THS and Upper GHS, where possible, we have extrapolated their use to the whole of the GHS to show the relative sequence of fabric development. For a detailed review of the kinematic evolution of the Himalayan orogen, the reader is referred to Hodges (2000), Yin (2006), and Searle et al. (2011).

#### 4.1. The Sub-Himalayan Zone

The Sub-Himalayan zone represents a ~6000 m thick unmetamorphosed sequence of mid Miocene-Pleistocene synorogenic sedimentary rocks belonging to the Siwaliks Group (Decelles, Gehrels, Quade, & Ojha, 1998; Paudel & Arita, 2000; Upreti, 1999). The Siwaliks Group contains fluvial mudstones, siltstones, shales, and subordinate sandstones and conglomerates, deposited in the wedge-top basin foredeep system of the Himalayan foreland (Decelles et al., 1998; Upreti, 1999).

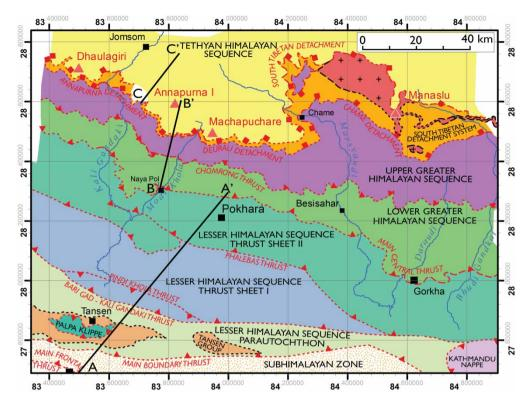


Figure 3. Simplified tectono-stratigraphic map of Western Region, Nepal. Major tectonic units and bounding faults and shear zones are labelled. The locations of cross sections are also given.

The Siwaliks Group is bound below by the Main Frontal Thrust (MFT) and above by the Main Boundary Thrust (MBT) which both dip approximately NE (Upreti, 1999). Following deposition, the Siwaliks Group was deformed into a number of south-verging thrust-fold structures (Upreti, 1999).

#### 4.2. The Lesser Himalayan Sequence

The Lesser Himalayan Sequence lies above the Sub-Himalayan Zone in the low-level foothills of Western Region, Nepal. The LHS comprises Mid Proterozoic to Early Palaeozoic sedimentary rocks derived from the Indian continent that collectively form the Nawakot Complex (Parrish & Hodges, 1996; Stöcklin, 1980). This complex is unconformably overlain by a succession of Upper Carboniferous to Early Miocene sedimentary rocks belonging to the Tansen Group (Sakai, 1983). The allochthonous Palpa Klippe of Lower Nawakot Group strata, has been tectonically emplaced over the Tansen Group.

*The Nawakot Complex* (Stöcklin, 1980) is the equivalent to the Midland Formation of Le Fort (1975). It is divided by an erosional unconformity into the Lower and Upper Nawakot Groups (Stöcklin, 1980).

The Lower Nawakot Group in Western Region, Nepal consists of the Kuncha, Fagfog, Dandagaon, Nourpul and Dhading formations, listed from oldest to youngest (Stöcklin, 1980). These formations comprise a mix of phyllites, quartzites, slates, sandstones, and carbonates, with minor conglomerates and amphibolites (Paudel & Arita, 2000; Stöcklin, 1980). Fossil algal and stromatolite horizons within the Dhading Formation are Early Palaeozoic in age (probably Cambrian, Stöcklin, 1980). The Lower Nawakot Group has a minimum thickness of 4300–6800 m as its base is not exposed in Nepal (Stöcklin, 1980; Paudel & Arita, 2000).

*The Upper Nawakot Group* unconformably overlies the Lower Nawakot Group with an erosional basal contact (Stöcklin, 1980; Paudel & Arita, 2000). In Western Region, Nepal, this group consists of the Benighat (older) and the Malekhu (younger) formations. These contain slates, phyllites, limestones, dolomites and quartzite boulder beds (Stöcklin, 1980). The Upper Nawakot Group has a thickness of 4300–6000 m (Stöcklin, 1980; Paudel & Arita, 2000).

*The Tansen Group* is found in the southernmost exposure of the LHS, unconformably overlying the Nawakot Complex (Paudel & Arita, 2000; Sakai, 1983). It consists of a 3000 m thick succession of Late Carboniferous to Early Miocene sedimentary rocks comprising diamictites, conglomerates, sandstones, basalts, quartzites and shales unconformably overlain by shales and sandstones (Paudel & Arita, 2000, 2006a; Upreti, 1999). Sedimentary rocks above the unconformity represent the first foreland basin sediments of the Himalayan orogen, deposited between the Eocene to Mid Miocene during initial uplift and erosion of the High Himalaya (Najman, Enkin, Johnson, Robertson, & Baker 1994; Paudel & Arita, 2000; Sakai, 1983).

The LHS is bound to the south by the MBT and to the north by the Main Central Thrust (MCT), which both strike approximately NW-SE and dip towards the NE, approximately orthogonal to the length of the mountain belt (Colchen et al., 1986; Le Fort, 1975; Searle et al., 2008). Internally the LHS is divided into several thrust sheets that form the Lesser Himalayan Duplex (Paudel & Arita, 2000, 2006a, 2006b). The MBT and MCT form the floor and roof thrusts, respectively, of this duplex. The Lesser Himalayan Duplex comprises the Parautochthon and Thrust Sheets I and II (Paudel & Arita, 2000). The structural arrangement of these thrust sheets is displayed in cross section A-A' (Paudel & Arita, 2000, 2006a, 2006b). Bedding measured within the LHS exposed in the Modi Khola Valley close to the MCT strikes approximately NW-SE with a variable dip that frequently changes direction from NE to SW due to smallscale folding. The LHS increases in metamorphic grade from SW to NE from the diagenetic zone through achizone and epizone rocks to chlorite grade (Paudel & Arita, 2000, 2006a, 2006b).

#### 4.3. The Greater Himalayan Sequence

The Greater Himalayan Sequence (GHS) lies above the LHS and represents the metamorphic core of the Himalayan orogen. In Western Region, Nepal, the GHS outcrops on the south facing slopes of the High Himalaya and consists of Mesoproterozoic to Early Palaeozoic medium to high-grade metasedimentary rocks and crustal melts derived from the Indian continent (Parrish & Hodges, 1996). The GHS of the Dhaulagiri-Annapurna-Manaslu Himalaya can be divided into the Lower and Upper GHS and the South Tibetan Detachment System (STDS). The GHS is bound by brittle-ductile shear zones, with the MCT at its base and the South Tibetan Detachment (STD) at its top (Le Fort, 1975; Searle, 2010; Searle et al., 2008). Metamorphism and anatexis of the GHS associated with extrusion and exhumation occurred during the Himalayan orogeny between Oligocene and Miocene times (Corrie & Kohn, 2011; Hodges et al., 1996).

*The Lower GHS* has an approximate structural thickness of 4800–6000 m and consists of medium- to high-grade metasedimentary rocks with protoliths equivalent to the Nawakot Complex of the LHS (Larson & Godin, 2009; Stöcklin, 1980). The lower portion of the Lower GHS comprises quartzites, semipelites and phyllites and an augen-orthogneiss layer (Bouchez & Pêcher, 1981; Colchen et al., 1986; Hodges et al., 1996; Larson & Godin, 2009; Le Fort, 1975). The upper portion of the Lower GHS contains massive quartzites, marbles, dolomitic marbles, metacarbonates and schists (Colchen et al., 1986; Hodges et al., 1996; Larson & Godin, 2009; Le Fort, 1975). Metamorphic grade increases structurally upwards from chlorite grade – lower

greenschist facies to garnet grade – upper greenschist facies (Larson & Godin, 2009; Hodges et al., 1996).

*The Upper GHS* has an approximate structural thickness of 6500–7200 m in the Kali Gandaki and Modi Khola valleys and 8500–9000 m in the Marsyandi Valley (Searle & Godin, 2003) and consists of kyanite- to sillimanite-grade mid-crustal metasedimentary rocks, migmatites and leucogranites (Colchen et al., 1986; Hodges et al., 1996; Le Fort, 1975). The Upper GHS of the Dhaulagiri-Annapurna-Manaslu Himalaya is divided into three units described from bottom to top as; Unit I, consisting of kyanite to sillimanite-grade calc-silicate gneisses and pelitic gneisses and Unit III, consisting of sillimanite-grade orthogneisses, schists and migmatites (Colchen et al., 1996; Le Fort, 1975). Leucogranite dykes and sills are found throughout the Upper GHS, some of which are concordant with local foliation and deformed, whilst others are discordant to the local foliation and occasionally underformed (Gleeson & Godin, 2006; Hodges et al., 1996; Larson & Godin, 2009).

The South Tibetan Detachment System (STDS) is defined as the portion of stratigraphy that forms the hanging wall of the normal-sense ductile shear zone, locally named as the Annapurna Detachment (Kali Gandaki Valley), Deurali Detachment (Modi Khola Valley) and Chame Detachment (Marsyandi Valley) and forms the footwall of the brittle-ductile normal sense South Tibetan Detachment (STD) (see below). The STDS has an approximate structural thickness of 2200 m in the Kali Gandaki Valley,  $\sim 1200$  m in the Modi Khola Valley and  $\sim 4000$  m in the Manaslu region (Searle & Godin, 2003). The STDS consists of diopside-scapolite grade to biotite-grade calc-silicate gneisses, metacarbonates and marbles (Colchen et al., 1986; Hodges et al., 1996; Larson & Godin, 2009; Le Fort, 1975). In the Marsyandi Valley the Manaslu Leucogranite forms a 3-4 km thick leucogranite pluton at the top of the STDS (Searle & Godin, 2003). Metapelitic rocks and orthogneiss are also recognised within the STDS surrounding the Manaslu Leucogranite (Gleeson & Godin, 2006; Larson et al., 2010). Previously defined units within the STDS include the Larjung Unit in the Kali Gandaki Valley (Larson & Godin, 2009), the Annapurna Yellow Formation in the Modi Khola Valley (Hodges et al., 1996) and Unit IV and Unit V in the Nar Valley in the Marsyandi region (Gleeson & Godin, 2006). Additionally, new mapping of the STD in the Kali Gandaki Valley north of its previously mapped position now incorporates parts of the Annapurna Yellow Formation, Sanctuary Formation and Nilgiri Formation into the STDS. Elsewhere, the Annapurna Yellow Formation, Sanctuary Formation and Nilgiri Formation can be found structurally above the STD and, in such cases, these strata belong to the THS. However, the parts of these formations in the Kali Gandaki Valley that are re-mapped into the footwall of the STD are now considered to be part of the GHS. In order to differentiate rocks from the same formation that can be found in both the footwall (i.e. GHS) and hangingwall (i.e. THS) of the STD, and to amalgamate the different stratigraphic units found in different regions of mapped STDS, the strata within the STDS are collectively redefined as STDS metacarbonates, which includes marbles and subordinate metapelitic layers, STDS metapelitic rocks and STDS orthogneiss.

The base of the GHS is bound by the top-to-the-SW Main Central Thrust (MCT), which represents the basal thrust of the brittle-ductile Main Central Thrust Zone (MCTZ) (Searle et al., 2008). In the Modi Khola Valley, the MCT strikes approximately WNW-ESE with a dip of  $30-40^{\circ}$  to NNE. The top of the GHS is bound by the STD, which forms a top-down-to-the-NE low-angle normal fault at the top of the STDS (Searle, 2010). The STD strikes approximately WNW-ESE, dipping  $\sim 30^{\circ}$  towards the NNE in the Modi Khola Valley and  $\sim 15-20^{\circ}$  towards the NNE in the Kali Gandaki Valley. The STDS forms a brittle-ductile normal-sense detachment horizon, with a ductile shear zone at its base. This ductile shear zone is identified as the Annapurna Detachment in the Kali Gandaki Valley (Godin, Brown, & Hanmer, 1999), the Deurali

Detachment in the Modi Khola Valley (Hodges et al., 1996) and the Chame Detachment in the Marsyandi Valley (Coleman, 1996). Shear sense indicators from the Upper GHS and overlying THS in the Kali Gandaki suggest that normal-sense shearing on the STDS was followed by a phase of reverse-sense shearing (Godin, 2003).

These bounding shear zones are recognised in the field and from microstructures and metamorphic mineral assemblages observed in thin sections. Rocks in the footwall of the MCT contain original sedimentary structures (e.g. cross bedding, ripples) and are metamorphosed to chlorite grade or lower. Rocks in the hangingwall contain a pervasive MCT-parallel foliation and S-C shear fabrics, with a significant amount of dynamic recrstyallisation textures developed at chlorite grade or higher conditions (Bouchez & Pêcher, 1981; Searle et al., 2008). Rocks in the footwall of the STD are dynamically recrystallised and dominated by a pervasive STD-parallel foliation produced at biotite grade or higher conditions; they do not contain foliations that formed before the STD-parallel foliation (Larson et al., 2010; Searle et al., 2008). Rocks in the hangingwall of the STD contain foliations that pre-date the STD-parallel foliation and are only weakly metamorphosed to lower than biotite grade (Godin, 2003; Searle, 2010). The MCTZ and STDS were coevally active during the Early to Mid Miocene, facilitating extrusion and exhumation of the GHS (Godin, Grujic, Law, & Searle, 2006b).

The Upper GHS and Lower GHS are separated by a thrust fault identified in the Modi Khola Valley as the Chomrong Thrust (Hodges et al., 1996). In Kali Gandaki Valley the Kalopani Shear Zone (KSZ) forms a ductile reverse-sense shear zone within Unit III (Vannay & Hodges, 1996).

A strong, pervasive foliation is observed throughout the GHS, striking between NW-SE and WNW-ESE and dipping  $\sim 20-40^{\circ}$  towards NNE-NE. This foliation predates a number of foliations in the overlying THS and is defined as the S3 foliation on the map (See section 4.4. for a description of S1–S2, which are observed in the THS). Elongation mineral lineations associated with S3 are commonly observed in the GHS, plunging towards the NE and ENE. A later foliation (S4) related to reverse-sense shearing on the STDS and KSZ is commonly recorded by Godin (2003). The youngest fabric (S5) in the GHS is commonly observed as a distinct set of N-S striking sub-vertical joints, related to late-stage E-W extensional faulting in the Tethyan Himalayan Sequence (Coleman & Hodges, 1995; Godin, 2003).

#### 4.4. The Tethyan Himalayan Sequence

The THS lies above the GHS. In Western Region, Nepal, the THS forms the tops of many of the highest peaks in the region, including Annapurna I and Dhaulagiri, and in outcrop continues north beyond the border with southern Tibet. The THS in the Dhaulagiri-Annapurna-Manaslu Himal contains an almost continuous sequence of Cambro-Ordivician to Cretaceous marine sedimentary rocks that represent a large carbonate shelf sequence formed along the northern passive margin of the Indian plate (Bordet et al., 1971; Garzanti, 1999; Gradstein et al., 1992; Godin, 2003). From bottom to top (and oldest to youngest), the THS is divided into the Sanctuary, Annapurna Yellow, Nilgiri and Sombre formations, the Thini Chu & Lake Tilicho formations (mapped as a single unit) and the Jomsom, Bagung, and Lupra formations. Above these, lies the Chuku Group that is composed of the Chuku, Kagbeni and Muding units (Godin, 2003). The sequence consists of massive limestones, calcareous shales and pelites with localised dolomitic and sandy horizons (Godin, 2003). Cross section restoration of the THS indicates that the undeformed sequence has a stratigraphic thickness of 11 km (Godin, 2003). The THS is only weakly metamorphosed near its base and does not contain any leucogranites.

The THS is bound by the STD below and the Indus-Yarlung Suture Zone (IYSZ) above (Searle, 2010). The IYSZ is exposed in southern Tibet, north of the mapped area. Internally,

the THS is deformed into km-scale folds. These folds in the southernmost exposures of the THS are overturned and verge northwards with south dipping axial planes that are folded into parallelism with the STD (see cross sections B-B' and C-C' on the map) (Godin, 2003; Searle, 2010). North of this point, fold vergence progressively rotates, becoming upright in exposures close to Jomsom (Kali Gandaki Valley) and south-verging, north of Jomsom (Godin 2003; Searle 2010). These large folds are related to crustal thickening prior to extrusion and exhumation of the GHS (Godin, 2003; Godin, Yakymchuk, & Harris, 2011). There are also a large number of NE-SW striking normal faults within the THS of the Kali Gandaki Valley. These relate to late Miocene and Plio-Pleistocene extension of the Thakkhola graben, located in the upper reaches of the Kali Gandaki Valley (Hurtado, Hodges, & Whipple, 2001).

Within the THS of the Kali Gandaki Valley, Godin (2003) has documented the presence of five distinct deformation fabrics (S1-S5). These are described as: (1) a bedding sub-parallel foliation (S1) with associated isoclinal folding; (2) an overprinting crenulation cleavage (S2) related to the km-scale folds observed in the valley; (3) an STD-parallel foliation (S3) related to extrusion and exhumation of the GHS; (4) a post-peak metamorphic foliation (S4) related to reverse-sense shearing on the STDS and KSZ, sub-parallel to the STDS and (5) a late-stage N-S striking sub-vertical fabric (S5) related to extensional faulting along the Thakkhola graben (Godin, 2003). S1–S5 are all represented on the map.

#### 4.5. Recent deposits

Within the Kali Gandaki Valley, basin fill and glacial deposits are commonly observed and are related to syn- and post-tectonic sedimentation within the Thakkhola graben (Fort, Freytet, & Colchen, 1982; Godin, 2003; Hurtado et al., 2001).

#### 5. Conclusions

The geological map presented herein, represents a culmination of several decades of geological research of Western Region, Nepal that builds upon the original compilation map of Colchen et al. (1981). The use of professional cartographic software has facilitated integration of field mapping data, satellite imagery, topographic data and previously published maps, resulting in the creation of an updated map that is geospatially referenced to a higher degree of accuracy than previously available. The combination of previously published maps and new field mapping data reveals the detailed structure of LHS, GHS and THS on a single map. Furthermore, the detailed topographic and infrastructure information provides readers with a useful map to aid and encourage future research in the region.

#### Software

The geological map was originally constructed using Esri ArcGIS 10. The final draft was composed using Adobe Illustrator CS6.

#### Funding

Research supported by Natural Environment Research Council (training grant [NE/J50001X/1]) to AP and National Science Foundation grant [EAR0711207] to RDL.

#### Acknowledgements

We gratefully acknowledge the helpful revisions suggested by Laurent Godin, Bernhard Jenny and Robert Tucker that ultimately improved the overall quality of this map. We thank Research Councils UK for funding the open access publication of this manuscript.

#### ORCID

Andrew J. Parsons b http://orcid.org/0000-0001-7538-9418 Richard Law b http://orcid.org/0000-0001-6256-1944

#### References

- Bennison, G. M., Olver, P. A., & Moseley, K. A. (2013). An introduction to geological structures and maps (8th ed.). New York: Routledge.
- Bollinger, L., Avouac, J. P., Beyssac, O., Catlos, E. J., Harrison, T. M., Grove, M., ..., Sapkota, S. (2004). Thermal structure and exhumation history of the Lesser Himalaya in central Nepal. *Tectonics*, 23 1–19.
- Bordet, P., Colchen, M., Krummenacher, D., Le Fort, P., Mouterde, R., & Remy, M. (1971). Recherches Géologiques dans l'Himalaya du Népal, Région de la Thakkhola. *Centre National de la echerche Scientifique*, 86, 1–279.
- Bouchez, J.-L., & Pêcher, A. (1981). The Himalayan Main Central Thrust pile and its quartz-rich tectonites in central Nepal. *Tectonophysics*, 78, 23–50.
- Catlos, E. J., Harrison, T. M., Kohn, M. J., Grove, M., Ryerson, F. J., Manning, C. E., & Upreti, B. N. (2001). Geochronologic and thermobarometric constraints on the evolution of the Main Central Thrust, central Nepal Himalaya. *Journal of Geophysical Research: Solid Earth*, 106, 16177–16204.
- Colchen, M., Le Fort, P., & Pêcher, A. (1981). Geological map of Annapurnas-Manaslu-Ganesh Himalaya of Nepal, 1:200,000. Washington, D.C.: American Geophysical Union.
- Colchen, M., Le Fort, P., & Pêcher, A. (1986). Recherches géologiques dans l'Himalaya du Népal: Annapurna-Manaslu-Ganesh Himal (p. 136). Paris: Editions du Centre National de la Recherche Scientifique.
- Coleman, M. E. (1996). Orogen-parallel and orogen-perpendicular extension in the central Nepalese Himalayas. *Geological Society of America Bulletin*, 108, 1594–1607.
- Coleman, M. E., & Hodges, K. (1995). Evidence for Tibetan Plateau Uplift before 14-Myr Ago from a new minimum age for East-West extension. *Nature*, 374, 49–52.
- Coleman, M. E., & Hodges, K. V. (1998). Contrasting oligocene and miocene thermal histories from the hanging wall and footwall of the South Tibetan detachment in the central Himalaya from Ar-40/Ar-39 thermochronology, Marsyandi Valley, central Nepal. *Tectonics*, 17, 726–740.
- Corrie, S. L., & Kohn, M. J. (2011). Metamorphic history of the central Himalaya, Annapurna region, Nepal, and implications for tectonic models. *Geological Society of America Bulletin*, 123, 1863–1879.
- Decelles, P. G., Gehrels, G. E., Quade, J., & Ojha, T. P. (1998). Eocene-early Miocene foreland basin development and the history of Himalayan thrusting, western and central Nepal. *Tectonics*, 17, 741–765.
- De Ferranti, J. (2012). *Digital elevation models*. Viewfinder Panoramas. Retrieved November 13, 2014 from http://www.viewfinderpanoramas.org/
- Fort, M., Freytet, P., & Colchen, M. (1982). Structural and sedimentological evolution of the Thakkhola Mustang graben (Nepal Himalayas). Zeitschrift für Geomorphologie, 42, 75–98.
- Garzanti, E. (1999). Stratigraphy and sedimentary history of the Nepal Tethys Himalaya passive margin. Journal of Asian Earth Sciences, 17, 805–827.
- Gleeson, T. P., & Godin, L. (2006). The Chako antiform: A folded segment of the Greater Himalayan sequence, Nar Valley, Central Nepal Himalaya. *Journal of Asian Earth Sciences*, 27, 717–734.
- Godin, L. (2003). Structural evolution of the Tethyan sedimentary sequence in the Annapurna area, central Nepal Himalaya. *Journal of Asian Earth Sciences*, *22*, 307–328.
- Godin, L., Brown, R. L., & Hanmer, S. (1999). High strain zone in the hanging wall of the Annapurna detachment, central Nepal Himalaya. In A. Macfarlane, R. B. Sorkhabi, & J. Quade (Eds.), *Himalaya* and tibet: Mountain roots to mountain tops (Vol. 328, pp. 199–210). Boulder, CO: Geological Society of America Special Papers.
- Godin, L., Gleeson, T. P., Searle, M. P., Ullrich, T. D., & Parrish, R. R. (2006). Locking of southward extrusion in favour of rapid crustal-scale buckling of the Greater Himalayan sequence, Nar valley, central Nepal. Channel Flow, Ductile Extrusion and Exhumation in Continental Collision Zones, 268, 269–292.
- Godin, L., Grujic, D., Law, R. D., & Searle, M. P. (2006). Channel flow, ductile extrusion and exhumation in continental collision zones: an introduction. In R. D. Law, M. P. Searle, & L. Godin (Eds.), *Channel flow, ductile extrusion and exhumation in continental collision zones* (Vol. 268, pp. 1–23). London: The Geological Society.
- Godin, L., Yakymchuk, C., & Harris, L. B. (2011). Himalayan hinterland-verging superstructure folds related to foreland-directed infrastructure ductile flow: Insights from centrifuge analogue modelling. *Journal of Structural Geology*, 33, 329–342.

- Gradstein, F. M., von Rad, U., Gibling, M. R., Jansa, L. F., Kaminski, M. A., Kristiansen, I. L., ... Wiedmann, J. (1992). Stratigraphy and depositional history of the Mesozoic continental margin of central Nepal. *Geologisches Juhrbuch*, 77, 3–141.
- Hodges, K. V. (2000). Tectonics of the Himalaya and southern Tibet from two perspectives. *Geological society of America Bulletin*, 112, 324–350.
- Hodges, K. V., Parrish, R. R., & Searle, M. P. (1996). Tectonic evolution of the central Annapurna Range, Nepalese Himalayas. *Tectonics*, 15, 1264–1291.
- Hurtado, J. M., Hodges, K. V., & Whipple, K. X. (2001). Neotectonics of the Thakkhola graben and implications for recent activity on the South Tibetan fault system in the central Nepal Himalaya. *Geological Society of America Bulletin*, 113, 222–240.
- Jarvis, A., Reuter, H. I., Nelson, A., & Guevara, E. (2008). Hole-filled seamless SRTM data V4. In (Ciat), I. C. F. T. A. (Ed.). Retrieved November 13, 2014 from http://srtm.csi.cgiar.org.
- Larson, K. P., & Godin, L. (2009). Kinematics of the greater Himalayan sequence, Dhaulagiri Himal: implications for the structural framework of central Nepal. *Journal of the Geological Society*, 166, 25–43.
- Larson, K. P., Godin, L., Davis, W. J., & Davis, D. W. (2010). Relationships between displacement and distortion in orogens: Linking the Himalayan foreland and hinterland in central Nepal. Geological Society of America Bulletin, 122, 1116–1134.
- Le Fort, P. (1975). Himalayas: The collided range. Present knowledge of the continental arc. American Journal of Science, 275-A, 1–44.
- Martin, A. J., Ganguly, J., & Decelles, P. G. (2010). Metamorphism of greater and Lesser Himalayan rocks exposed in the Modi Khola valley, central Nepal. Contributions to Mineralogy and Petrology, 159, 203–223.
- Najman, Y., Appel, E., Boudagher-Fadel, M., Bown, P., Carter, A., Garzanti, E., ... Vezzoli, G. (2010). Timing of India-Asia collision: Geological, biostratigraphic, and palaeomagnetic constraints. *Journal* of Geophysical Research: Solid Earth, 115, B12. doi:10.1029/2010JB007673
- Najman, Y. M. R., Enkin, R. J., Johnson, M. R. W., Robertson, A. H. F., & Baker, J. (1994). Paleomagnetic dating of the earliest continental Himalayan foredeep sediments – Implications for Himalayan evolution. *Earth and Planetary Science Letters*, 128, 713–718.
- National Imagery & Mapping Agency (NI & MA). (2000). Department of defense, world geodetic system 1984, Its definition and relationships with local geodetic systems (3rd ed., NIMATechnical Report 8350.2). Retrieved November 13, 2014 from http://earth-info.nga.mil/GandG/publications/tr8350.2/ tr8350\_2.html.
- Parrish, R. R., & Hodges, K. V. (1996). Isotopic constraints on the age and provenance of the Lesser and Greater Himalayan sequences, Nepalese Himalaya. *Geological Society of America Bulletin*, 108, 904–911.
- Paudel, L. P., & Arita, K. (2000). Tectonic and polymetamorphic history of the Lesser Himalaya in central Nepal. *Journal of Asian Earth Sciences*, 18, 561–584.
- Paudel, L. P., & Arita, K. (2006a). The b-spacing values of white micas and their metamorphic implications in the Lesser Himalaya, central Nepal. *Journal of Asian Earth Sciences*, 27, 10–24.
- Paudel, L. P., & Arita, K. (2006b). Thermal evolution of the Lesser Himalaya, central Nepal: Insights from K-white micas compositional variation. *Gondwana Research*, 9, 409–425.
- Sakai, H. (1983). Geology of the Tansen group of the Lesser Himalaya in Nepal. Memoirs of the Faculty of Science. Kyushu Univ., Series D, 25, 27–74.
- Searle, M. P. (2010). Low-angle normal faults in the compressional Himalayan orogen; Evidence from the Annapurna-Dhaulagiri Himalaya, Nepal. *Geosphere*, 6, 296–315.
- Searle, M. P., Elliott, J. R., Phillips, R. J., & Chung, S. L. (2011). Crustal-lithospheric structure and continental extrusion of Tibet. *Journal of the Geological Society*, 168, 633–672.
- Searle, M. P., & Godin, L. (2003). The South Tibetan detachment and the Manaslu Leucogranite: A structural reinterpretation and restoration of the Annapurna-Manaslu Himalaya, Nepal. *Journal of Geology*, 111, 505–523.
- Searle, M. P., Law, R. D., Godin, L., Larson, K. P., Streule, M. J., Cottle, J. M., & Jessup, M. J. (2008). Defining the Himalayan Main Central Thrust in Nepal. *Journal of the Geological Society*, 165, 523–534.
- Stöcklin, J. (1980). Geology of Nepal and its regional frame. *Journal of the Geological Society*, 137, 1–34. Upreti, B. N. (1999). An overview of the stratigraphy and tectonics of the Nepal Himalaya. *Journal of Asian Earth Sciences*, 17, 577–606.
- Vannay, J. C., & Hodges, K. V. (1996). Tectonometamorphic evolution of the Himalayan metamorphic core between the Annapurna and Dhaulagiri, central Nepal. *Journal of Metamorphic Geology*, 14, 635–656.
- Yin, A. (2006). Cenozoic tectonic evolution of the Himalayan orogen as constrained by along-strike variation of structural geometry, exhumation history, and foreland sedimentation. *Earth-Science Reviews*, 79, 163–164.