

This is a repository copy of *Cloud-Assisted Safety Message Dissemination in VANET-Cellular Heterogeneous Wireless Network*.

White Rose Research Online URL for this paper: http://eprints.whiterose.ac.uk/88240/

Version: Accepted Version

## Article:

Liu, B, Jia, D, Wang, J et al. (2 more authors) (2017) Cloud-Assisted Safety Message Dissemination in VANET-Cellular Heterogeneous Wireless Network. IEEE Systems Journal, 11 (1). pp. 128-139. ISSN 1932-8184

https://doi.org/10.1109/JSYST.2015.2451156

## Reuse

Unless indicated otherwise, fulltext items are protected by copyright with all rights reserved. The copyright exception in section 29 of the Copyright, Designs and Patents Act 1988 allows the making of a single copy solely for the purpose of non-commercial research or private study within the limits of fair dealing. The publisher or other rights-holder may allow further reproduction and re-use of this version - refer to the White Rose Research Online record for this item. Where records identify the publisher as the copyright holder, users can verify any specific terms of use on the publisher's website.

## Takedown

If you consider content in White Rose Research Online to be in breach of UK law, please notify us by emailing eprints@whiterose.ac.uk including the URL of the record and the reason for the withdrawal request.



eprints@whiterose.ac.uk https://eprints.whiterose.ac.uk/

# Cloud-Assisted Safety Message Dissemination in VANET-Cellular Heterogeneous Wireless Network

Bingyi Liu, Dongyao Jia, Jianping Wang, Kejie Lu, and Libing Wu

Abstract-In vehicular ad-hoc networks (VANETs), efficient message dissemination is critical to road safety and traffic efficiency. Since many VANET-based schemes suffer from high transmission delay and data redundancy, integrated VANETcellular heterogeneous network has been proposed recently and attracted significant attention. However, most existing studies focus on selecting suitable gateways to deliver safety message from the source vehicle to a remote server, while rapid safety message dissemination from the remote server to a targeted area has not been well studied. In this paper, we propose a framework for rapid message dissemination that combines the advantages of diverse communication and cloud computing technologies. Specifically, we propose a novel Cloud-assisted Message Downlink dissemination Scheme (CMDS), with which the safety messages in cloud server are first delivered to the suitable mobile gateways on relevant roads with the help of cloud computing (where gateways are buses with both cellular and VANET interfaces), and then being disseminated among neighboring vehicles via vehicle-tovehicle (V2V) communication. To evaluate the proposed scheme, we mathematically analyze its performance and conduct extensive simulation experiments. Numerical results confirm the efficiency of CMDS in various urban scenarios.

*Index Terms*—Vehicular ad-hoc network (VANET), Cloud computing, VANET-cellular network, Safety Message, Data downlink dissemination.

#### I. INTRODUCTION

Nowadays, the advances in Vehicular Ad-hoc Network (VANET), Mobile Cloud Computing (MCC) and Cyber-Physical System (CPS) have given birth to the concept of Vehicular Cyber-Physical Systems (VCPS), boosting a growing interest in the design, development and deployment of VCPS for some emerging applications. A typical application in VCPS is to disseminate safety and traffic messages among vehicles, including accident warning, congestion information, route suggestion, etc., by Dedicated Short Range Communication (DSRC) based VANETs. In general, such VANETs

Bingyi Liu is with the School of Computer Science, Wuhan University, Wuhan, China, and the Department of Computer Science, City University of Hong Kong, China. Dongyao Jia is with the Institute for Transport Studies, University of Leeds, Leeds, UK. Jianping Wang is with the Department of Computer Science, City University of Hong Kong, China. Kejie Lu is with the School of Computer Engineering, Shanghai University of Electric Power, Shanghai, China, and with the Department of Electrical and Computer Engineering, University of Puerto Rico at Mayagüez, PR, USA. Libing Wu is with the School of Computer Science, Wuhan University, Wuhan, China.

This work was supported in part by a General Research Fund from Hong Kong Research Grant Council under project 120612 and project 61272462 from NSFC China, by National Natural Science Foundation of China No. 61272112, 61472287, and the Fundamental Research Funds for the Central University No. 2014211020202, by the funding project EP/ J002186/1 from the UK Engineering and Physical Sciences Research Council (EPSRC), and by Shanghai Oriental Scholar Program.

Manuscript submitted on July 17, 2015.

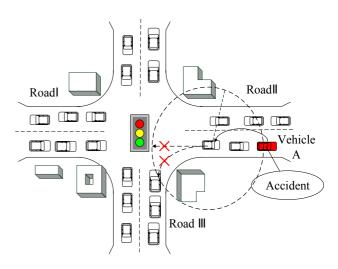


Fig. 1. An example of message delivery in traditional VANET.

provide two types of wireless communications, vehicle-to-vehicle (V2V) communication and vehicle-to-infrastructure (V2I) communication, respectively. Based on them, many VANET-based message dissemination schemes have been developed.

Although these VANET-based schemes are viable, it is still challenging to timely and reliably disseminate messages to a targeted area under the inherently intermittent vehicular networking environment, due to the limited transmission range of DSRC as well as the contention-based carrier-sense multiple access with collision avoidance (CSMA/CA) scheme in IEEE802.11p protocol. This problem becomes even worse in urban scenarios for the conventional broadcast schemes such as flooding and store-carry-forward [1].

As illustrated in Fig. 1, vehicle **A** on road **II** suffers from an accident and transmits an accident warning to vehicles on road **II**. However, due to the bad wireless channel condition, a vehicle on road **II** cannot further disseminate the safety message to vehicles on road **I** and **III** by using IEEE802.11p. As a result, vehicles on **I** and **III** may enter into road **II** and suffer traffic congestion.

For long-distance dissemination of safety messages, a better solution is the cellular network. Thus the above problem can be partly solved with the assistance of the integrated VANET-cellular heterogeneous networks [2]–[7]. In [2], for example, the authors put forward a VANET-3G integrated network architecture, in which vehicles are clustered based on different parameters. In these clusters, those vehicles equipped with 3G and IEEE802.11p interfaces are elected as gateway candidates

to connect local VANETs to Internet and, accordingly, transmit safety messages to the remote server. Therefore, through the mobile or stationary gateways that can provide Internet access, the message transmission coverage can be further extended.

Despite the importance of the existing solutions, we first note that there is lack of data downlink dissemination strategy indicating how to rapidly deliver the safety message from the remote server to the vehicles in targeted area. In fact, this is a complicated work for traditional VANET-based centralized solution [8]. Currently, the efficient urban transportation management requires massive traffic data, such as sensors and videos, distributed in large urban areas, which cannot be handled by the sole VANET technology and traditional centralized intelligent transportation systems. More servers are required in different regions to collect the instantaneous traffic information. Secondly, when a traffic accident happens somewhere, it is important to make timely decision of the targeted areas and vehicles for message dissemination to avoid traffic congestion. Thus the distributed servers need to cooperately determine the targeted areas and desired receivers. In this circumstance, a cloud-assisted VANET solution will be a more flexible and effective choice to solve the problem of downlink strategy [9], [10].

In the past few years, cloud computing has been widely adopted to help handle complicated computing work that can hardly be accomplished locally [11]. The combination of VANET and cloud computing has propelled our capability even further [4], [12]–[15]. Generally speaking, the mobiles could upload to delegate time-consuming and energy consuming tasks to clouds [12]. Cloud-assisted VANET can acquire instantaneous traffic flows, have macro-control of the geographical position of all vehicles, make an accurate assessment of the cause of the congestion and traffic flow, and determine the targeted area and desired recipients [16]. Therefore, it can send the safety message containing the position of accident scene, severity of accident, the estimation of accident duration and even different route to vehicles distributed in different areas.

In this paper, we propose a cloud-assisted safety message dissemination framework for an integrated system that consists of both cloud infrastructure and VANET-cellular heterogeneous wireless networks. Specifically, we consider an integrated VANET-cellular network where the buses act as mobile gateways. Cloud servers, on the other hand, can acquire instantaneous traffic flows data and the geographical position of all mobile gateways, and hence efficiently deliver important traffic information (traffic accident, route recommendation, etc.) to the vehicles in the targeted area. In our framework, a bus-based network is a practice solution as wireless backbone in an urban scenario for the following reasons: Firstly, governments do not need to pay upfront cost to deploy a large quantity of infrastructures. In fact, many buses nowadays access Internet with their cellular devices [17]. Secondly, a public transportation system provides access to a large set of users (e.g., the passengers themselves) and is already designed to guarantee the coverage of the urban area. Finally, travel times can be predicted from the transportation system time table [18].

In our framework, the data downlink dissemination strategy is implemented by two steps. The first step is to disseminate messages from a cloud server to suitable gateways. The cloud server makes an accurate assessment of the traffic flow and determines the targeted area, and then determines the suitable mobile gateways which the safety messages are transmitted to. The second step is to deliver messages from the gateways to targeted vehicles, which can be implemented via V2V communication. Specifically, to reduce packet loss and redundancy caused by broadcasting, we design a distributed approach to select the delegators forward and backward. The proposed scheme can not only disseminate messages efficiently and rapidly, but also significantly reduce the cellular communication cost, which is more easily accepted by users.

Our main contributions in this paper are threefold. 1) Based on cloud computing technology, we propose a VANET-cellular heterogeneous architecture in which buses are considered as mobile gateway providers. 2) We propose a Cloud-assisted Message Downlink dissemination Scheme (CMDS), indicating how cloud server disseminates the safety messages to desired vehicles. Specifically, we design a parallel multi-point message dissemination approach to locally broadcast safety messages among vehicles, which can significantly reduce packet loss and message redundancy. 3) We analyze the dissemination delay until all the desired vehicles receive the safety messages. This analysis can help to know how to reduce the delay more efficiently.

The rest of this paper is organized as follows. We first discuss the related work in Section II. The main approach for safety message dissemination will then be presented in Section III. Based on this approach, we mathematically analyze the performance in Sections IV. We validate our analysis through simulation in Section V, before concluding the paper in Section VI.

#### II. RELATED WORK

In the literature, existing message dissemination strategies can be classified into two categories according to the transmission medium: VANET-based scheme and integrated VANET-cellular heterogeneous scheme [19]. In addition, cloud technologies have recently been adopted in some message dissemination schemes. In the rest of this section, we will discuss them one by one.

#### A. VANET-based Message Dissemination

In the first category, the messages are disseminated in VANETs with a store-carry-forward manner, where vehicles exchange data packets when they are within the communication range of each other. In [20], the farthest neighbor node is selected as the relay to transmit the safety message. However, this scheme may suffer from a high packet error rate (PER) and a large path loss. As a result, the message retransmission would waste time and bandwidth especially in a high density traffic environment. The cross layer broadcast protocol (CLBP) in [21] used the metrics of geographical locations, channel condition and velocities of vehicles to select an optimal relaying vehicle node. Analytical and simulation

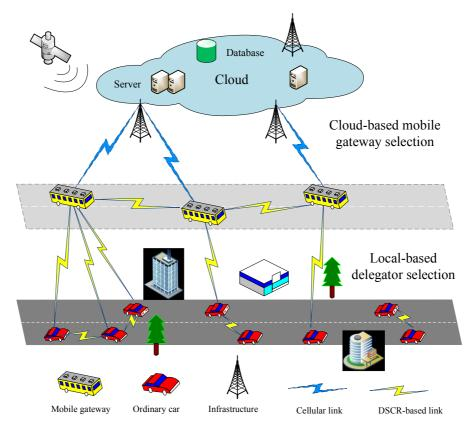


Fig. 2. Architecture of cloud-assisted VANET-cellular heterogeneous wireless networks.

results showed that the proposed cross-layer approach can quickly and reliably deliver emergency messages while minimize the broadcast message redundancy. However, for the pure VANET-based message dissemination, the transmission delay may significantly increase in sparse traffic scenarios and the system performance cannot be guaranteed.

### B. Integrated VANET-cellular Heterogeneous Message Dissemination

In the second category, safety messages are first transmitted to Internet through gateways and then be delivered to the vehicles in the targeted area. With the extensive deployments of 3G/4G base stations, researchers begin to concentrate on gateway selection approach to connect VANET to the Internet. In [2], the authors put forward a VANET-3G integrated network architecture in which vehicles are clustered based on different parameters. In these clusters, those vehicles equipped with 3G and IEEE802.11p interface cards are elected as gateway candidates to connect VANET to Internet. In [3], the authors proposed gateway selection method considering traffic priority first, with the purpose of ensuring the Quality of Service (QoS) of different traffic data. Nevertheless, we note that most of the existing studies focus on the uplink strategy which indicates how to select a suitable gateway by source vehicle to upload message to a server, while the downlink message dissemination strategy is seldom considered. In [22], thr authors first put forward Connection Stability Aware Partner-based Hierarchical Mobile IPv6 (CSA-PHMIPv6) in which mobile nodes select partners with whom communication can last for a sufficiently long time by employing the Link Expiration Time (LET) parameter.

#### C. Cloud-Assisted Message Dissemination

The development of cloud computing technology brings means to the message dissemination in VANET, and gives birth to the concept of vehicular cloud computing. In [23], the authors proposed a framework which aims at smooth migration of all or only a required portion of an ongoing IP service between a data center (DC) and user equipement of a 3GPP mobile network to another optimal DC with no service disruption. In [24], the author also discussed the challenges these trends present to mobile network operators, and demonstrated the possibility of extending cloud computing beyond data centers toward the mobile end user, providing end-to-end mobile connectivity as a cloud service. In [16], Olariu et al. proposed the idea of vehicular clouds by taking traditional VANET to the clouds. The motivation is that the massive sensors deployed on vehicles, streets as well as parking area provide abundant communication and computational resources, which could potentially bring benefits to the resource providers as well. But they did not discuss the potential structural framework for vehicular clouds. In [25], the authors put forward, for the first time, the taxonomy of future VANET clouds. Additionally, they also discussed the challenges of the security and privacy in VANET clouds. In [26], three types of vehicular computing are described: Networks as a Service (NaaS), Storage as a Service (STaaS) and Data as a Service (DaaS). The core concept of NaaS is that

the cloud collects the information of the vehicles which prefer to offer Internet access service, thus the cloud can provide the most suitable connection to the vehicle whenever needed. Researchers in [27] designed a system to help vehicles search for mobile cloud servers that are moving nearby and discover their services and resources. The system leverages the RSUs as cloud directories to record mobile cloud servers registration. The RSUs share their registration data to enable vehicles to discover and consume the services of mobile cloud servers within a certain area.

## III. CLOUD-ASSISTED SAFETY MESSAGE DISSEMINATION SCHEME

In this section, we elaborate on the proposed cloud-assisted VANET-cellular architecture for rapid safety message dissemination as well as its critical functions.

## A. The Architecture

Fig. 2 shows the proposed architecture of cloud-assisted VANET-cellular heterogeneous wireless networks. The architecture consists of three tiers of nodes. The low-tier nodes are the ordinary vehicles which collect instantaneous traffic information and broadcast it to local area only by using IEEE 802.11p protocols. The high-tier nodes are the distributed cloud servers which can provide timely traffic information and suitable traffic guidance. The mid-tier nodes, namely Gateway Service Providers (GPs), are the buses which provide Internet accessing service and exchange information between the Internet and the neighboring vehicles. Therefore, GPs should support both cellular communication and IEEE 802.11p protocols, being registered to clouds.

The general message dissemination process under the proposed architecture is as follows. At the beginning, the GPs which are willing to provide Internet access should dynamically report to the cloud their basic information such as geographic coordinates, access delay, bandwidth, etc. Also, the GPs should broadcast this basic information to their neighbors so that they can get a list of surrounding gateway providers. The ordinary vehicles could send the safety message to the cloud through the selected gateways. Then, the cloud send the message to the gateways in the targeted area, which will then disseminate the message to vehicles around.

To implement the message dissemination process, some preliminaries, including gateway registration and targeted area definition, are required. In addition, gateway decision and message broadcasting among vehicles are the critical steps for the message dissemination. All of these schemes are addressed as follows.

## B. Preliminaries

1) Gateway Registration: In our design, a GP candidate creates a registration packet containing its basic information: (a) Movement information including geographical position, velocity, and moving direction. (b) Networking information such as connected networking type (LTE, 3G, Wi-Fi and WiMAX) [26], receive signal strength, as well as the networking load

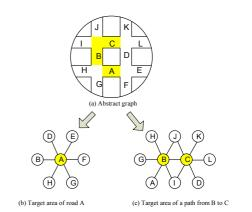


Fig. 3. Targeted area definition.

which indicates the number of vehicles to be served by the GP.

Firstly, The GP candidates send the packet to the cloud. Then, the cloud records the related information in the database of Gateway Pool, and sends back a Gateway ID (GID) to the registering GPs. The GPs should periodically report their status to the cloud [28].

Based on the information from vehicles and sensors, the cloud can instantaneously construct the gateway location map as well as the traffic matrix [8], and then estimate the road segment traffic loads and delays accordingly.

2) Targeted Area Definition: When an accident happens, vehicles in the targeted area are supposed to receive the safety message which indicates the accident location and the rescheduled route [29]. The targeted area calculation will be a complicated work which should be supported by mass of historical and real-time data. In this paper, we define a targeted area as the roads that are intersecting with the road where accident happens. To better illustrate the definition, we consider two different situations in Fig. 3(a). In case one, a vehicle on road A is assumed to suffer from an accident. Cloud would preferentially send the safety message to nearby roads including B, D, E, F, G and H. Similarly, if a fire happens in one building on road K, the fire truck on road H could send a road reservation message to cloud to reserve road Band C. Then cloud will immediately disseminate the message to vehicles on road A, G, H, J, K, L, D and I. In these two situations, cloud should make a rapid and precise decision so that the accident could be solved in a most efficient way.

In Fig. 3(b) and Fig. 3(c), each node represents a road and there is an edge between two road segments if they are intersecting. If a shortest *n*-roads path is calculated by the Dijkstra algorithm with each road having the same weight, We can derive that the targeted area of this path contains 6 + 2(n - 1) roads.

## C. A Cloud-Based Approach to Select the Mobile Gateways

Intuitively, the cloud should disseminate the safety message to the gateways which are evenly distributed on the road so that all the vehicles can acquire the message from nearby gateways directly. However, due to irregular traffic flow, gateways are normally unevenly distributed in geographical areas

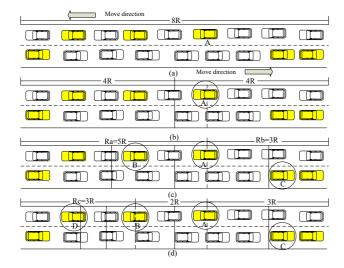


Fig. 4. Gateway selection approach by cloud.

in practice. Therefore, the cloud, which has the real-time traffic density and gateways distribution, should choose the gateways whose transmission range can cover more vehicles on the road and avoid two gateways being too close at the same time.

We assume that there are 8 gateway candidates running on an 8R-meters road, as shown in Fig. 4(a). In addition, all vehicles have an identical maximum transmission range of Rwhen they communicate to each other using IEEE 802.11p protocols. The detail of selection method can be described as follows.

- 1) Firstly, we divide the road into two parts with equal distance and select the vehicle A as gateway provider which is nearest to the middle point of the road, as shown in Fig. 4(b).
- 2) Secondly, in Fig. 4(c), we take the position of vehicle A as the splitting point and divide the road into two segments  $RS_a$  and  $RS_b$ , then cut the two road segments into two parts with equal distance. Likewise, we select the vehicles B and C as gateway providers which are nearest to the middle point in these two parts.
- 3) At last, as shown in figure Fig. 4(d), we take B and C as the splitting point and continually divide the road. As the length of the left road segment of vehicle B is more than 2R, it should do the same step as step (2). Thus vehicle D is selected as the last vehicle gateway.

After the procedure of gateway selection, vehicle A, B, C and D are selected as gateways which will receive the safety message from the cloud subsequently.

## D. A Distributed approach to select the Delegator Forward and Backward

In the previous study, researchers mostly assume that the safety message is sent by only one vehicle, named the source vehicle, and design the corresponding broadcast protocol. Also, most studies address the issue of message dissemination on merely one road. Situation will be very different in cloudbased VANET environment. After the cloud receives the safety message, it will deliver the message to several suitable

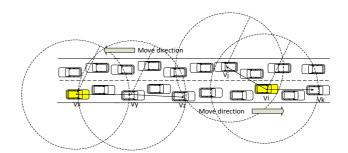


Fig. 5. A distributed delegator selection approach.

gateway vehicles, as stated previously. The problem is that how these gateway vehicles can deliver the message to the vehicles nearby with lower transmission delay and less data redundancy, which is regarded as a critical issue in cloud-based VANET environments. To the best of our knowledge, such an issue has not been fully studied so far.

In this paper, instead of only considering one road, a parallel multi-point safety message dissemination approach is proposed from an overall perspective of road, aiming to maximize the broadcast coverage area and minimize the date redundancy and transmission delay. Our approach is based on the following common observation: Vehicles driving on the same direction are relatively static to each other. Even if a disseminator keeps broadcasting the message, few new vehicles can be reached. Therefore, we consider that gateways should relay the "disseminator role" to the farthest receiver forward and backward after broadcasting the safety message, which ensures that the remote vehicles can acquire the safety message immediately. Since some gateways may broadcast the message at the same time slot, the delegator selection process of the gateway should be terminated when the vehicles in front are detected that they have already received the safety message, thus data redundancy could be reduced significantly.

As shown in Fig. 5, it is assumed that vehicle  $V_i$  and  $V_x$  are selected as the gateways to disseminate the message.  $V_i$  prefers to choose vehicle  $V_k$ , which is the farthest one within the transmission coverage and moves in the same direction, as the forward delegator. On the other hand,  $V_j$  that is farthest from  $V_i$  at the back will be selected as the backward delegator. Likewise,  $V_x$  would choose  $V_y$  as its forward delegator.  $V_y$  detects the vehicles ahead have not receive the message and continue to select the delegator. However, when  $V_j$  finds that the vehicles ahead have already received the message from  $V_z$ , the delegator selection process of  $V_i$  will stop. The concrete implementation of delegator selection method will be introduced as follows.

When a gateway receives the safety message, it broadcast the message rapidly, along with its basic information including velocity, geographical position, and moving direction.  $c\_dir$ and  $r\_dir$  are the moving direction of current broadcast vehicle and receiver vehicle. The nearby vehicles will reply a message to indicate the gateway to stop the delegator selection process if they have already received the safety message from other gateways. Otherwise, they will decide the time  $T_w$  to send a feedback message [30]. The gateway will choose the vehicle, which replies the feedback message the earliest, as the delegator, and send a confirm message to it.

As mentioned above, the vehicle farthest from the gateway within the transmission range has the highest priority as the delegator. Another factor we consider is the relative velocity. a lower relative velocity means a more stable link between the source vehicle and the delegator candidate. So a relaying metric F that is used to calculate  $T_w$  is given by:

$$F = \alpha_1 \left( 1 - \frac{\Delta d}{D \max} \right) + \alpha_2 \left( \frac{\Delta V}{2V \max} \right) \tag{1}$$

where  $\Delta d$  is the distance between the current broadcasting vehicle and one delegator candidate within the transmission range,  $D \max$  denotes the maximum of  $\Delta d$ ,  $\Delta V$  is the relative velocity between the current broadcasting vehicle and one delegator candidate,  $V \max$  denotes the maximum of  $\Delta V$ ,  $\alpha_1$ and  $\alpha_2$  are the weight factors that are configured by vehicle,  $\alpha_1 + \alpha_2 = 1$ . For instance, vehicles are relatively steady in a high density traffic environment, it can set a larger  $\alpha_1$  so that the message can be delivered more faster. Otherwise, a larger  $\alpha_2$  can be set, so that packet error rate(PER) of message delivery can be reduced.

The calculation of  $T_w$  can be referred to [31] in which the concept of minislot is proposed. The length of minislot is  $\tau$ , then we divide the Distributed Inter-frame Spacing (DIFS) interval into k number of minislots, and partition the value of  $F_{max} - F_{min}$  into k segments at the same time. The value  $e_0$  of each segment is  $(F_{max} - F_{min})/k$ . Thus value of  $T_w$  will be set as *i* minislots, if the metric of *F* is within  $[F_{max} + (i-1) \cdot e_0, F_{min} + i \cdot e_0]$ , where  $i \in [1, k]$ . However, the collision may occurs if the delegator candidates select the same minislot. In this case, it will continue to divide  $e_0$  into k segments, each of which being  $e_1 = e_0/k$ , and then the vehicle chooses a minislot and start the back-off stage again. The preudocode of delegator selection is shown in Algorithm 1.

The delegator will repeat the same procedure as gateway vehicle. However, there is no need to select the delegator in the opposite propagation direction. In most cases, there are a large numbers of buses moving on the roads in city environment, so the buses only need to transmit the safety message in one hop, regardless of the delegator selection. Accordingly, the transmission delay of safety message on these roads will be significantly minimized.

#### IV. MATHEMATICAL ANALYSIS

In this section, we mathematically analyze the dissemination delay of the proposed message dissemination scheme, which is helpful to understand how the safety message is swiftly transmitted to the desired receivers.

#### A. Problem Definition

Here, we develop an analytical model to analyze the performance of the proposed scheme. To make the proposed scheme mathematically tractable, we have the following assumptions:

- 1) Vehicles on the single road are poisson distributed, and  $\lambda$  denotes its mean value per meter.
- 2) The physical channel is reliable and error-free.

6

## Algorithm 1 Delegator selection algorithm

- 1: vehicle  $V_y$  receive a safety message from  $V_x$ .
- 2: if  $V_y$  has received the safety message before then
- 3: send a message to  $V_x$  to terminate the delegator selection.

4: else

5: **if**  $r\_dir = c\_dir$  **then** 

6: **if**  $V_y$  is in the moving direction of  $V_x$  **then** 

7: go to line 18.

```
8: else
```

9:

10:

11:

12:

13:

14:

15:

18:

19:

20:

22:

23:

27:

32:

set the NAV

end if

else

- if  $V_y$  is in the opposite moving direction of  $V_x$  then go to line 18.
- else
  - set the NAV.
- 16: **end if**
- 17: end if
  - if  $0 < retry < r_{max}$  then
    - Compute the F.
    - Start the back-off timer.

```
21: else
```

- Divide the minislot and map F to one of the minislot.
- Start the back-off timer, and go to line 18.
- 24: end if
- 25: while the back-off timer !=0 do
- 26: **if**  $V_y$  receives the feedback message replying the same safety message **then** 
  - Stop the timer and set the NAV.
- 28: break.
- 29: **end if**
- 30: end while
- 31: **if** the back-off timer=0 **then** 
  - Reply a feedback message, and *retry++*.
- 33: end if
- 34: vehicle  $V_y$  receives a feedback message.
- 35: **if**  $V_y$  has received the same safety message before **then**
- 36: send a message to indicate  $V_y$  to stop selecting delegator in next hop.
- 37: **else**
- 38: delete the feedback message.

```
39: end if
```

40: **end if** 

3) The identical transmission range is R meters.

Safety message dissemination delay  $T_A$  is defined as the time interval from the time that the safety message is formulated in cloud server until the time that all the vehicles in targeted area receive the message. Suppose that the cloud should send the safety message to S roads. Thus, we have:

$$T_A = \max\{T_1, T_2, \dots, T_s\}$$
 (2)

where  $T_i(i=1,2,...,s)$  is the time point when all the vehicles on road  $R_i$  receive the message.

Without loss of generality, we consider the time interval TR for one of the roads R. Before the analysis, we first

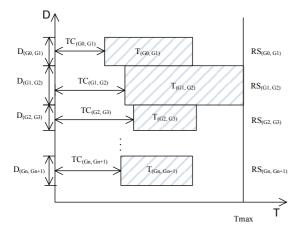


Fig. 6. Safety message dissemination chart.

introduce the following notations. We use  $G_i(i=1, 2, ..., n)$  to denote the vehicles that are selected as mobile gateways on the road R. Then road R will be cut into n + 1 segments denoted as  $RS_{(G_i,G_{i+1})}$  respectively. Specially,  $RS_{(G_0,G_1)}$ and  $RS_{(G_n,G_{n+1})}$  are the first and last segment respectively.  $L_{(G_i,G_{i+1})}$  denotes the distance of  $RS_{(G_i,G_{i+1})}$ .  $TS_{(G_i,G_{i+1})}$ is the delay when all the vehicles on  $RS_{(G_i,G_{i+1})}$  receive the safety message.  $D_{(G_i,G_{i+1})}$  represents the traffic density. We use  $W_{(G_i,G_{i+1})}$  to denote the workload of the road segment which represents the number of vehicles to receive the safety message.  $W_{(G_i,G_{i+1})}$  can be seen as a constant value in a short time interval.

For better understanding, we depict Fig. 6 in which a analysis charts for a road R is given where  $TC_{(G_i,G_{i+1})}$  is the time point when the gateway on this segment receives the safety message from the cloud. As the gateways almost sense the similar signal strength on the same road, we assume in this paper, that the difference of  $TC_{(G_i,G_{i+1})}$  in different road segments is small enough that the safety message dissemination on different road segments will not interfere with each other. The workload  $W_{(G_i,G_{i+1})}$  in each road segment is represented by a rectangle. The width of the rectangle represents  $D_{(G_i,G_{i+1})}$  which is the traffic density of the road segment, and the length represents  $T_{(G_i,G_{i+1})}$ . So we have:

$$T_{(G_i,G_{i+1})} = TC_{(G_i,G_{i+1})} + TS_{(G_i,G_{i+1})}$$
(3)

$$T_{max} = \max\left\{T_{(G_0,G_1)}, T_{(G_1,G_2)}, \dots, T_{(G_n,G_{n+1})}\right\}$$
(4)

where  $T_{max}$  is the time when all vehicles on the road R receive the safety message.

We can see from above analysis that a shorter distance of maximum road segment and more disseminators can make contribution to minimize the  $T_{max}$ . This is also the theory foundation of the gateway and delegator selection method we proposed in this paper. Our objective is to calculate the TS for one of the road segment, so  $T_A$  and  $T_{max}$  can be calculated by Eq. (2) and Eq. (4).

#### B. Average hops between two gateways

Let x denote the random variable of vehicles which enter in a l-meters length road [32]. Therefore the probability mass function(PMF) of x and its expectation can be represented as:

$$P(x=n) = \frac{(\lambda l)^n}{n!} e^{-\lambda l}$$
(5)

$$E\left(x\right) = \lambda l \tag{6}$$

Let d denote the distance between the adjacent vehicles and it is equal to  $v \cdot t$ . As the time interval t between the two vehicles is exponential distribution, so we have:

$$P\left(d=k|d\leq R\right) = \frac{1-e^{-\left(\frac{\lambda\cdot R}{v}\right)}}{1-e^{-\left(\frac{\lambda\cdot R}{v}\right)}}$$
(7)

$$E(d) = \frac{v}{\lambda} - \frac{R}{e^{\left(\frac{\lambda \cdot R}{v}\right) - 1}}$$
(8)

The expected number of neighboring vehicles is:

$$E\left(s\right) = \left\lfloor\frac{R}{E\left(d\right)}\right\rfloor\tag{9}$$

Then the expected hops on a l-meters length road can be calculated as :

$$h(l) = \left\lfloor \frac{E(x) - 1}{E(s)} \right\rfloor = \left\lfloor \frac{\lambda \cdot l - 1}{E(s)} \right\rfloor$$
(10)

#### C. Transmission delay in one hop

Here, the transmission delay in one hop  $T_h$  is defined as the time interval from the time that the safety message arrives at the head of queue until the time that the delegator is determined and receives the confirm message. It includes:

- 1)  $T_{aifs}$  being the arbitration inter-frame space which can refer to IEEE802.11e.
- 2)  $T_{sm}$  consisting of the back-off time, the frozen time due to other transmission, the retransmissions time caused by the safety message error or collisions, a successful safety message transmission.
- 3)  $T_{fm}$  consisting the retransmission time due to feedback message collisions, and a successful feedback message transmission time.
- 4)  $T_{cm}$  consisting of the retransmission time caused by confirm message collision and successful confirm message transmission time.

So  $T_h$  can be calculated as:

$$T_h = T_{aifs} + T_{sm} + T_{fm} + T_{cm} \tag{11}$$

After the gateway obtains the safety message from the cloud, it will choose a back-off timer w and broadcast the message when the timer goes to 0. Thus  $T_{sm}$  can be represented as:

$$T_{sm} = \sum_{m=0}^{\infty} e^m \left(1 - e\right) \left[ \left( w + tsifs + \frac{l_{sm}}{r_b} \right) + m \left( w + t_{sifs} + \frac{l_{sm}}{r_b} \right) \right]$$
(12)

where  $e^m(1-e)$  is the probability of the successful safety message transmission after m retransmissions [33].  $w+t_{sifs}+$   $l_{sm}/r_b + m \left(w + t_{sifs} + l_{sm}/r_b\right)$  is the corresponding time taken in the retransmission process.

 $T_{fm}$  is calculated by:

$$T_{fm} = F_0 t_0 + \sum_{m=1}^{r_{max}} \left( \prod_{j=0}^{m-1} C_j \right) F_m t_m$$
(13)

where  $C_m$ ,  $F_m$  and  $t_m$  are the probability of collision of feedback message, the successful transmission of feedback message, and the average time taken for a delegator successfully replying a feedback frame at back-off stage m respectively.

 $T_{cm}$  is calculated by:

$$T_{cm} = \sum_{m=0}^{\infty} q_4^m \left(1 - q_4\right) \left[ \left(t_{sifs} + t_{cm}\right) + m \left(t_{sifs} + t_{cm\_r}\right) \right]$$
(14)

where  $q_4^m (1 - q_4)$  is the probability that the current broadcast vehicle successfully sends a confirm message at back-off stage m, and  $t_{sifs} + t_{cm} + m (t_{sifs} + t_{cm\_r})$  is the corresponding delay. Since a vehicle could get the feedback message immediately after it broadcasts the safety message in the last hop, the delay  $T_l$  in the last hop is less than T, and we have:

$$T_{l} = T_{sm} + \sum_{m=0}^{\infty} q_{4}^{m} \left(1 - q_{4}\right) \left[ \left(t_{sifs} + t_{fm}\right) + m \left(t_{sifs} + t_{fm\underline{r}}\right) \right]$$
(15)

Let TS denote the expected safety message transmission delay in a segment and  $l_s$  denote the length of the road segment. According to Eq. (10) and Eq. (15), we have:

$$T_h \cdot \left[\frac{h(l_s)}{2} - 1\right] + T_l \le TS \le T_h \cdot [h(l_s) - 1] + T_l \quad (16)$$

#### V. SIMULATION

In this section, we evaluate the performance of the proposed scheme via OMNeT++ simulator. OMNeT++ is an extensible, modular, component-based C++ simulation library and framework, primarily for building network simulators. Road traffic simulation is performed by SUMO, which is well-established in the domain of traffic engineering. To perform IVC evaluations, both simulators are running in parallel, connected via a TCP socket. Movement of vehicles in the road traffic simulator SUMO is reflected in movement of nodes in an OMNeT++ simulation. In particular, we will first explain the simulation settings and then validate the mathematical model developed previously. We will then investigate the impact of various factors on the system performance.

#### A. Simulation Settings

For the moving trace of vehicles, we employ the opensource microscopic space-continuous time-discrete traffic simulator SUMO to generate the movements of vehicle nodes. Since there are few protocols to address the problem of downlink strategy of safety message dissemination, in this paper, we compare the performance of our scheme (CMDS) with CLBP and the common flooding scheme. Specifically, we assume that a source vehicle suffers from an accident and broadcasts a safety message surroundings. The bus which




Fig. 7. Two scenarios for the simulation. (a) a road. (b) a grid-like map.

TABLE I PARAMETERS SETTING OF VANET INTERFACE.

Parameters	Value
Physical/Mac protocols	IEEE802.11p
Transmission range	R=250m
CW Min/Max	31/1023
Data Rate	11Mb/s
Traffic simulator	SUMO
Safety message size	512bytes
Feedback message size	14bytes
Confirm message size	10bytes
Number of vehicles on road/map	100/600
Max vehicle speed	14m/s
Carrier frequency	2.4GHz
Transmission power	10mW
RSS Threshold	-89dBM
Bit rate	18Mbps
$\alpha_1$	0.8
$\alpha_2$	0.2
$r_{max}$	7

receives the message at the earliest time will upload the message to the cloud.

The dissemination delay is defined as interval from the time that the safety message is formulated by the source vehicle until the time that all vehicles receive it. We test the dissemination delay in different scenarios as shown in Fig. 7. In the Fig. 7(a), we deploy 100 vehicles on a 2-kilometers road. The source vehicle only needs to disseminate the safety

TABLE II Parameters setting of LTE Advanced Interface.

Parameters	Value
Physical/Mac protocols	LTE Advanced
Carrier frequency	2GHz
eNodeB Trans Power	15W
System Loss	1dB
Packet size	512bytes
Uplink channel bit rate	10Mbps
downling channel bit rate	1000Mbps

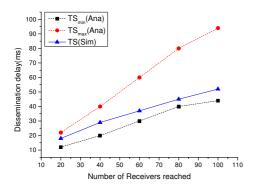


Fig. 8. Comparing with analytical results.

message to the other vehicles on this road. We deploy 600 vehicles on a grid-like map as shown in the Fig. 7(b). The proportion of buses varies from 2%-10%. All vehicles are equipped with IEEE802.11p device and buses we deployed can connect to cloud through their LTE interface card. Table I and Table II list the simulation parameters of VANET and LTE network, respectively.

The simulation includes three parts: (1) Comparing the simulation results with the analytical results.(2) Studying the dissemination delay under different proportion of buses. (3) Comparing the performance with other protocols in terms of dissemination delay and overhead.

#### B. Validation of analytical results

We first verify the performance analysis of Sections IV on the safety message dissemination. We suppose that two buses are elected as the gateways which bracket a 2-kilometers road segment. We then investigate the message dissemination on this road segment.

Fig. 8 shows both simulation results and analytical results. We can observe that the simulation results fall into the range of the analytical results, which validates our mathematical analysis. Moreover, the message dissemination delay is much closer to analytical minimum value. This is because the elected gateways disseminate safety message simultaneously on both ends of the road segment.

#### C. Impact of bus distribution on message dissemination

In this part, we evaluate the impact of the the bus distribution on the effectiveness of our strategy. Fig. 9(a) shows the safety message dissemination to vehicles on a single road. we can see that the delays are quite similar with different bus distribution ratio. This is because uploading and downloading safety message from the cloud would cost longer time compared to the time for V2V communication in case of high intervehicle connectivity, and the dissemination process would stop earlier than the gateway obtains the safety message from the cloud. Therefore in this case, the main factor affecting the message dissemination is the quality of V2V communication.

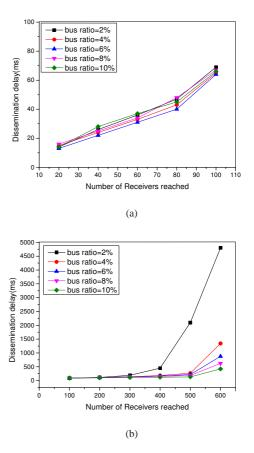


Fig. 9. Impact of bus distribution ratio on dissemination delay in different scenarios. (a) the road. (b) the grid-like map.

Fig. 9(b) shows a scenario in which vehicles runs on the grid-like map. We can see from the figure that the dissemination period is a time-consuming process when the bus distribution ratio is 2%. This is because the dissemination process will cost relatively long time on the roads where buses are sparsely distributed. When the bus distribution ratio is more than 6%, the dissemination delay decreases significantly and is less than 1s. When the bus distributed on the road by using the proposed gateway selection method. Almost all the vehicles can get the safety message from a gateway directly. In this case, the major influential factor of the message dissemination is the quality of LTE communication.

In Practice, the pre-arranged bus route and schedule may vary in different urban scenarios, which to some degree may have impact on the performance of our strategy. To facilitate the mathematical analysis and simulation, we assume that the buses on the road are subject to Poisson distribution. Nevertheless, through the comparison of the above two figures, we can readily see that the scale of targeted area has little impact on the effectiveness of our scheme, while increasing the bus distribution ratio is the most effective way to reduce delay.

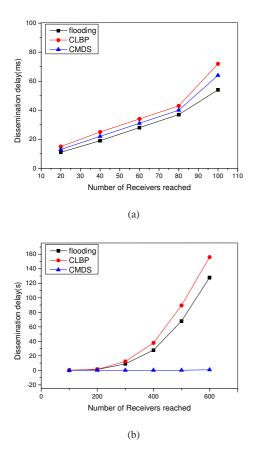


Fig. 10. Comparing with other protocols in terms of dissemination delay in different scenarios. (a) the road. (b) the grid-like map.

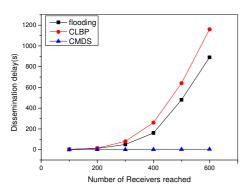


Fig. 11. Comparing with other protocols in terms of dissemination delay when considering the traffic lights and buildings influence.

#### D. Comparing with other protocols

We now compare the performance in terms of the dissemination delay and overhead among the three protocols. The overhead is the number of safety messages needed to be sent by vehicles to reach all receivers. The bus distribution ratio is set to 6%. As shown in Fig. 10(a), we can see that our scheme shows the similar performance with CLBP and the flooding scheme in case of a single road. However, the result will be quite different for grid-like scenarios, as shown in Fig. 10(b).

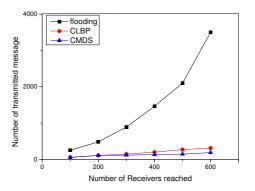


Fig. 12. Comparing with other protocols in terms of overhead.

The dissemination delay of our scheme is much lower than the other two schemes.

To investigate the impact of traffic lights and buildings on the system performance, we deploy traffic lights at all intersections and buildings on road side, where the time interval between traffic light changes is set to 30 seconds, and all vehicles are assumed to communicate with each other on onedimensional road due to the severe signal attenuation caused by buildings. We can see from Fig. 11 that the performance difference among three schemes is more significant. Meanwhile, the traffic lights and buildings have a little influence on the performance of our scheme.

Fig. 12 shows the communication overhead of the three schemes. We can see that the overhead of our scheme and CLBP is much lower than flooding. In our proposed scheme, vehicles could always acquire safety message from the gateway directly in the scenario with normal gateway density, so the overhead of our scheme is relative lower than that of CLBP. The comparison shows our scheme is effective in disseminating safety messages to a wide range of targeted area, with both low dissemination delay and overhead.

## VI. CONCLUSIONS

In this paper, we have proposed a cloud-assisted downlink safety message dissemination framework to effectively disseminate traffic information by exploiting the advantages of both wireless networking and cloud computing technologies. In our framework, the cloud collects massive traffic flow information and selects a set of gateways, which are buses equipped with both cellular and VANET interfaces. Once a gateway receives the message from the cellular network, it will further distribute the message to nearby vehicles by V2V communication. To minimize packet loss and redundancy caused by broadcasting, we have designed a parallel multi-point safety message dissemination approach. To evaluate the performance of the proposed scheme, we have mathematically analyzed the dissemination delay of our scheme, which is helpful to understand how the safety message is swiftly transmitted to the desired receivers. We also have verified the effectiveness of our scheme by extensive simulation experiments. These results show that the proposed scheme not only can disseminate

messages efficiently and rapidly, but also can significantly reduce the cellular communication cost.

#### REFERENCES

- J. Luo, X. Gu, T. Zhao, and W. Yan, "Mi-vanet: a new mobile infrastructure based vanet architecture for urban environment," in *Vehicular Technology Conference Fall (VTC 2010-Fall), 2010 IEEE 72nd.* IEEE, 2010, pp. 1–5.
- [2] A. Benslimane, T. Taleb, and R. Sivaraj, "Dynamic clustering-based adaptive mobile gateway management in integrated vanet-3g heterogeneous wireless networks," *Selected Areas in Communications, IEEE Journal on*, vol. 29, no. 3, pp. 559–570, 2011.
- [3] G. Zhioua, N. TABBANE, H. LABIOD, and S. TABBANE, "A fuzzy multi-metric qos-balancing gateway selection algorithmin a clustered vanet to lte advanced hybrid cellular network," *Vehicular Technology, IEEE Transactions on*, vol. 64, no. 2, pp. 804–817, 2014.
  [4] F. J. Martinez, C.-K. Toh, J.-C. Cano, C. T. Calafate, and P. Manzoni,
- [4] F. J. Martinez, C.-K. Toh, J.-C. Cano, C. T. Calafate, and P. Manzoni, "Emergency services in future intelligent transportation systems based on vehicular communication networks," *Intelligent Transportation Systems Magazine, IEEE*, vol. 2, no. 2, pp. 6–20, 2010.
- [5] Q. Zhao, Y. Zhu, C. Chen, H. Zhu, and B. Li, "When 3g meets vanet: 3g-assisted data delivery in vanets," *Sensors Journal, IEEE*, vol. 13, no. 10, pp. 3575–3584, 2013.
- [6] P. Salvo, F. Cuomo, A. Baiocchi, and A. Bragagnini, "Road side unit coverage extension for data dissemination in vanets," in Wireless On-demand Network Systems and Services (WONS), 2012 9th Annual Conference on. IEEE, 2012, pp. 47–50.
- [7] R. Crepaldi, R. Beavers, B. Ehrat, M. Jaeger, S. Biersteker, and R. Kravets, "Loadingzones: leveraging street parking to enable vehicular internet access," in *Proceedings of the seventh ACM international* workshop on Challenged networks. ACM, 2012, pp. 23–30.
- [8] M. Gerla, "Vehicular cloud computing," in Ad Hoc Networking Workshop (Med-Hoc-Net), 2012 The 11th Annual Mediterranean. IEEE, 2012, pp. 152–155.
- [9] D. Jia, R. Zhang, K. Lu, J. Wang, Z. Bi, and J. Lei, "Improving the uplink performance of drive-thru internet via platoon-based cooperative retransmission," *Vehicular Technology, IEEE Transactions on*, vol. 63, no. 9, pp. 4536–4545, 2014.
- [10] D. Jia, K. Lu, and J. Wang, "A disturbance-adaptive design for vanetenabled vehicle platoon," *Vehicular Technology, IEEE Transactions on*, vol. 63, no. 2, pp. 527–539, 2014.
  [11] C.-F. Lai, H.-C. Chao, Y.-X. Lai, and J. Wan, "Cloud-assisted real-time
- [11] C.-F. Lai, H.-C. Chao, Y.-X. Lai, and J. Wan, "Cloud-assisted real-time transrating for http live streaming," *Wireless Communications, IEEE*, vol. 20, no. 3, 2013.
- [12] L. Gu, D. Zeng, and S. Guo, "Vehicular cloud computing: A survey," in *Globecom Workshops (GC Wkshps)*, 2013 IEEE. IEEE, 2013, pp. 403–407.
- [13] J. Wan, D. Zhang, Y. Sun, K. Lin, C. Zou, and H. Cai, "Vcmia: A novel architecture for integrating vehicular cyber-physical systems and mobile cloud computing," *Mobile Networks and Applications*, vol. 19, no. 2, pp. 153–160, 2014.
- [14] J. Wan, D. Zhang, S. Zhao, L. T. Yang, and J. Lloret, "Contextaware vehicular cyber-physical systems with cloud support: architecture, challenges, and solutions," *Communications Magazine, IEEE*, vol. 52, no. 8, pp. 106–113, 2014.
- [15] J. Wan, C. Zou, K. Zhou, R. Lu, and D. Li, "Iot sensing framework with inter-cloud computing capability in vehicular networking," *Electronic Commerce Research*, vol. 14, no. 3, pp. 389–416, 2014.
  [16] S. Olariu, T. Hristov, and G. Yan, "The next paradigm shift: from
- [16] S. Olariu, T. Hristov, and G. Yan, "The next paradigm shift: from vehicular networks to vehicular clouds," *Mobile Ad hoc networking: the cutting edge directions, Wiley and Sons, New York*, pp. 645–700, 2012.
- [17] R. Hussain, F. Abbas, J. Son, S. Kim, and H. Oh, "Using public buses as mobile gateways in vehicular clouds," in *Consumer Electronics (ICCE)*, 2014 IEEE International Conference on. IEEE, 2014, pp. 175–176.
- [18] U. G. Acer, P. Giaccone, D. Hay, G. Neglia, and S. Tarapiah, "Timely data delivery in a realistic bus network," *Vehicular Technology, IEEE Transactions on*, vol. 61, no. 3, pp. 1251–1265, 2012.
- [19] S. Panichpapiboon and W. Pattara-Atikom, "A review of information dissemination protocols for vehicular ad hoc networks," *Communications Surveys & Tutorials, IEEE*, vol. 14, no. 3, pp. 784–798, 2012.
- [20] Y. Bi, H. Zhao, and X. Shen, "A directional broadcast protocol for emergency message exchange in inter-vehicle communications," in *Communications*, 2009. ICC'09. IEEE International Conference on. IEEE, 2009, pp. 1–5.

- [21] Y. Bi, L. X. Cai, X. Shen, and H. Zhao, "Efficient and reliable broadcast in intervehicle communication networks: A cross-layer approach," *Vehicular Technology, IEEE Transactions on*, vol. 59, no. 5, pp. 2404– 2417, 2010.
- [22] T. Taleb and K. B. Letaief, "A cooperative diversity based handoff management scheme." *IEEE Trans. on Wireless Communications*, vol. 9, no. 4, pp. 1462–1471, 2010.
- [23] T. Taleb and A. Ksentini, "Follow me cloud: Interworking federated clouds & distributed mobile networks." *IEEE Network Magazine*, vol. 27, no. 5, pp. 12–19, 2013.
- [24] T. Taleb, "Towards carrier cloud: Potential, challenges, & solutions." *IEEE Wireless Communications Magazine*, vol. 21, no. 3, pp. 80–91, 2014.
- [25] M. Eltoweissy, S. Olariu, and M. Younis, "Towards autonomous vehicular clouds," in Ad hoc networks. Springer, 2010, pp. 1–16.
- [26] K. Mershad and H. Artail, "A framework for implementing mobile cloud services in vanets," in *Cloud Computing (CLOUD), 2013 IEEE Sixth International Conference on.* IEEE, 2013, pp. 83–90.
  [27] M. Khaleel and H. Artail, "Finding a star in a vehicular cloud,"
- [27] M. Khaleel and H. Artail, "Finding a star in a vehicular cloud," *Intelligent Transportation Systems Magazine, IEEE*, vol. 5, no. 2, pp. 55–68, 2013.
- [28] Y.-W. Lin, J.-M. Shen, and H.-C. Weng, "Gateway discovery in vanet cloud," in *High Performance Computing and Communications (HPCC)*, 2011 IEEE 13th International Conference on. IEEE, 2011, pp. 951– 954.
- [29] S. Gupte and M. Younis, "Vehicular networking for intelligent and autonomous traffic management," in *Communications (ICC), 2012 IEEE International Conference on*. IEEE, 2012, pp. 5306–5310.
- [30] Q. Yang and L. Shen, "A multi-hop broadcast scheme for propagation of emergency messages in vanet," in *Communication Technology (ICCT)*, 2010 12th IEEE International Conference on. IEEE, 2010, pp. 1072– 1075.
- [31] H. Shan, W. Zhuang, and Z. Wang, "Distributed cooperative mac for multihop wireless networks," *Communications Magazine*, *IEEE*, vol. 47, no. 2, pp. 126–133, 2009.
- [32] K. Abboud and W. Zhuang, "Modeling and analysis for emergency messaging delay in vehicular ad hoc networks," in *Global Telecommunications Conference*, 2009. GLOBECOM 2009. IEEE. IEEE, 2009, pp. 1–6.
- [33] D. Xu, T. Sakurai, and H. L. Vu, "Mac acess delay in ieee 802.11 e edca," in Vehicular Technology Conference Fall (VTC 2006-Fall), 2006 IEEE 64th. IEEE, 2006, pp. 1–5.



**Bingyi Liu** is currently pursuing the Ph.D. degree under a joint program with the Department of Computer Science, Wuhan University, Wuhan, China, and the Department of Computer Science, City University of Hong Kong, Kowloon, Hong Kong. He received the B.Sc. degree in computer science from Wuhan Institute of Technology, Wuhan, China, in 2011. His research interests include wireless networks, vehicular ad-hoc network, and internet of things.



**Dongyao Jia** received the B.E. degree in automation from Harbin Engineering University, Harbin, China, in 1998, the M.E. degree in automation from Guangdong University of Technology, Guangzhou, China, in 2003, and Ph.D. degree in computer science from City University of Hong Kong in 2014. He is currently a Research Fellow in Institute for Transport Studies (ITS), University of Leeds, UK. He was a visiting scholar in University of Waterloo in 2014. He worked as a senior engineer in the telecom field in China from 2003 to 2011. He also took part

in the establishment of several national standards for home networks. His current research interests include vehicular cyber-physical systems, traffic flow modeling, and internet of things.

#### IEEE SYSTEM JOURNAL, VOL. XX, NO. YY, MONTH 2015



Jianping Wang is an associate professor in the Department of Computer Science at City University of Hong Kong. She received the B.S. and the M.S. degrees in computer science from Nankai University, Tianjin, China in 1996 and 1999, respectively, and the Ph.D. degree in computer science from the University of Texas at Dallas in 2003. Her research interests include dependable networking, optical networks, cloud computing, service oriented networking and data center networks.



Kejie Lu (S'01-M'04-SM'07) received the BSc and MSc degrees in Telecommunications Engineering from Beijing University of Posts and Telecommunications, Beijing, China, in 1994 and 1997, respectively. He received the PhD degree in Electrical Engineering from the University of Texas at Dallas in 2003. In 2004 and 2005, he was a Postdoctoral Research Associate in the Department of Electrical and Computer Engineering, University of Florida. In July 2005, he joined the Department of Electrical and Computer Engineering, University of Puerto

Rico at Mayagüez, where he is currently an Associate Professor. Since January 2014, he has been an Oriental Scholar with the School of Computer Engineering, Shanghai University of Electric Power, Shanghai, China. His research interests include architecture and protocols design for computer and communication networks, performance analysis, network security, and wireless communications.



Libing Wu received the BSc. and MSc degrees in Computer Science from Central China Normal University, Wuhan, China, in 1994 and 2001, respectively, and Ph.D. degree in Computer Science from Wuhan University, Wuhan, China, in 2006. He was a visiting scholar in advanced networking lab in University of Kentucky, USA, in 2011. He is currently a professor in the Department of Computer Science at Wuhan University, Wuhan, China. His research interests include wireless sensor networks, network management and distributed computing.